

AFB/PPRC.7/11 30 November, 2011

Adaptation Fund Board Project and Programme Review Committee Seventh Meeting Durban, 12 December, 2011

PROPOSAL FOR MAURITANIA

I. Background

- 1. The Operational Policies and Guidelines for Parties to Access Resources from the Adaptation Fund, adopted by the Adaptation Fund Board, state in paragraph 41 that regular adaptation project and programme proposals, i.e. those that request funding exceeding US\$ 1 million, would undergo either a one-step, or a two-step approval process. In case of the one-step process, the proponent would directly submit a fully-developed project proposal. In the two-step process, the proponent would first submit a brief project concept, which would be reviewed by the Project and Programme Review Committee (PPRC) and would have to receive the approval by the Board. In the second step, the fully-developed project/programme document would be reviewed by the PPRC, and would finally require Board's approval.
- 2. The Templates Approved by the Adaptation Fund Board (Operational Policies and Guidelines for Parties to Access Resources from the Adaptation Fund, Annex 3) do not include a separate template for project and programme concepts but provide that these are to be submitted using the project and programme proposal template. The section on Adaptation Fund Project Review Criteria states:

For regular projects using the two-step approval process, only the first four criteria will be applied when reviewing the 1st step for regular project concept. In addition, the information provided in the 1st step approval process with respect to the review criteria for the regular project concept could be less detailed than the information in the request for approval template submitted at the 2nd step approval process. Furthermore, a final project document is required for regular projects for the 2nd step approval, in addition to the approval template.

- 3. The first four criteria mentioned above are:
 - 1. Country Eligibility,
 - 2. Project Eligibility,
 - 3. Resource Availability, and
 - 4. Eligibility of NIE/MIE.
- 4. The fifth criterion, applied when reviewing a fully-developed project document, is:
 - 5. Implementation Arrangements.
- 5. Based on the Adaptation Fund Board Decision B.9/2, the first call for project and programme proposals was issued and an invitation letter to eligible Parties to submit project and programme proposals to the Adaptation Fund was sent out on April 8, 2010.
- 6. According to the paragraph 41 of the operational policies and guidelines, a project or programme proposal needs to be received by the secretariat not less than nine weeks before a Board meeting, in order to be considered by the Board in that meeting.
- 7. The following programme concept titled "Enhancing Resilience of Communities to the Adverse Effects of Climate Change on Food Security in Mauritania" was submitted by the World Food Programme (WFP), which is a Multilateral Implementing Entity of the Adaptation Fund. This is the second submission of the project. It was submitted to the 15th Adaptation Fund Board meeting as a programme concept and and the Board decided to:

- a) Not endorse the project concept, as supplemented by the clarification response provided by the World Food Programme (WFP) to the request made by the technical review:
- b) Request that the WFP reformulates the proposal taking into account the following:
 - i. The proponent should further demonstrate the cost effectiveness and relevance of the village-level approach, especially in a context of pastoral migration;
 - ii. Accordingly, the proponent should revise the project's budget and look for synergies, especially regarding the ecosystem based adaptation measures, the training and community mobilization activities;
 - iii. More information on the current status of the main technical services that will be supported by the project, such as the name, size, level of coverage at the communal, regional, national level, is needed;
 - iv. Training and awareness raising in the communities should be harmonized at least at practical level, whether it is related to more general issues of climate change or individual coping mechanisms, as all of these activities aim to improve the resilience of the communities;
 - v. The project should emphasize on the sustainability of the proposed income generating activities (IGA) and explore different approaches to that aim. This includes (i) capacity building of community organizations and technical services, to exploit the economic potential of the proposed value-chains, (ii) exploring the establishment of economic interest groups, (iii) undertake market study for the most promising of the IGA identified or (iv) explore the establishment of a microcredit scheme to support the income generating activities, as compared to providing grants with funds from the Adaptation Fund, to ensure a financial sustainability of the IGA:
 - vi. The proponent should explain how the project will ensure institutional sustainability especially at the local level, as local leadership is needed to facilitate diffusion of knowledge and expertise for rehabilitation techniques and the maintenance of ecosystems, as well as sound exploitation of natural resources;
 - vii. Based on an analysis of the results framework, the project should describe the areas of synergy and complementarity with the International Fund for Agricultural Development/Global Environment Facility (IFAD/GEF) adaptation project "Support to the adaptation of agricultural production systems that are vulnerable to climate change" and IFAD/GEF sustainable land-use management project "Participatory Environmental Protection and Poverty Reduction in the Oasis of Mauritania"; and
 - viii. Finally, this project should build on the UNDP/GEF project "Conservation of Biodiversity Through Participatory Rehabilitation of Degraded Land in Arid and Semi-Arid Cross-Border Zones of Mauritania and Senegal", because that project has brought up valuable lessons learned pertaining to community ecosystem rehabilitation and livelihoods improvement through development of potentially lucrative IGAs.

c) Further request the WFP to transmit the observations referred to under item (b) above to the Government of Mauritania, on the understanding that a revised concept might be submitted at a later date.

(Decision B.15/18)

- 8. The current resubmission was received by the secretariat in time to be considered in the 16th Adaptation Fund Board meeting. The secretariat carried out a technical review of the project proposal, assigned it the diary number MTN/MIE/Food/2011/1/PC and filled in a review sheet.
- 9. In accordance with a request to the secretariat made by the Adaptation Fund Board in its 10th meeting, the secretariat shared this review sheet with WFP, and offered it the opportunity of providing responses before the review sheet was sent to the Project and Programme Committee of the Adaptation Fund.
- 10. The secretariat is submitting to the Project and Programme Review Committee the summary of the programme, prepared by the secretariat, in the following section. The secretariat is also submitting to the Committee the technical review sheet and the responses provided by WFP, in an addendum to this document.

Project Summary

Mauritania - Enhancing Resilience of Communities to the Adverse Effects of Climate Change on

Food Security in Mauritania Implementing Entity: *WFP*

Project/Programme Execution Cost: USD 622,946 Total Project/Programme Cost: USD 6,557,328

Implementing Fee: USD 459,013 Financing Requested: USD 7,639,287

Project Background and Context:

Mauritania is a large West African country particularly vulnerable to climate change-induced drought, decreasing rainfall and flash flood.

The project goal is to increase the resilience and food security of communities to the impacts of climate change by providing them the information, organization, skills and means to improve the foundations on which their livelihoods are based.

To that end, the project will promote enhanced environmental governance through ecological monitoring, the management and sharing of climate change knowledge, and the mobilization and involvement of communities to adapt to climate change and build resilient food secure livelihoods.

The programme presents three components:

<u>Component 1</u>: Support Technical Services and the communities they serve to better understand climate risks, their impact on livelihoods and food security, and devise relevant and realistic adaptation plans and measures (USD 1,491,120)

This component aims to improve the analytic and skills base of Government and NGO technical services at different levels in order to enable them to adequately mobilize and support communities to undertake their own analysis of climate change impacts and prepare specific adaptation plans – including harmonized plans for livestock, land and water management. The component prepares the mobilization, local analysis and planning capacity and empowerment on which the identification of interventions made in Components 2 and 3, and the sustainability of those interventions, ultimately hinges.

<u>Component 2</u>: Design and implement concrete adaptation measures identified through community adaptation planning to combat desertification and improve food security (USD 2,680,830)

Component 2 will promote climate resilience by protecting threatened resources from the effects of climate change, natural and anthropogenic (unsustainable coping strategies). The activities under this component are characterized by their fundamentally defensive character. The identification of activities is tentative, and based on well-tested and proven appropriate approaches and technologies. The balance of these intervention, their size and location, will be discussed and agreed upon as part of the community adaption planning workshops, and it may be the case that additional or alternative interventions will be proposed. Overall, it is expected that 1,500-2,000 ha of dunes will be fixated, 1,000-1,500 ha of vulnerable zones will be protected, 1,000-1,500 ha of community fuel wood forests will be planted and water retention structures will be built, covering approximately 500ha.

<u>Component 3</u>: Diversify and strengthen the livelihoods of the most vulnerable population by measures identified through community adaptation planning (USD 2,385,378)

This component is an important pillar in ensuring that communities and vulnerable households become less vulnerable, more food secure, and better able to pursue livelihoods that are in harmony and supportive of sustainable management of natural resources. Again, the specific balance, size and distribution of these interventions will be subject to deliberation in the adaption planning phase of the project. For all sub-components, the project will pursue a practical, hands-on approach. Where a livelihood diversification activity has been selected by a village and is found feasible in the specific village context, a number of different intervention types (and their combination) will be used to achieve the desired target of full community ownership and self-reliant sustainment of the activities in question. This will include training, coaching, asset investments and, in particular, learning by doing. With respect to investments, the project will ensure that the assets created represent the most appropriate choice of technology, allowing the desired production, storage and marketing of outputs by villages and households. This will ensure future sustainability, including repair and replacement with local know-how and resources.

DATE OF RECEIPT:
ADAPTATION FUND PROJECT ID:
(For Adaptation Fund Board
Secretariat Use Only)





PROJECT/PROGRAMME PROPOSAL

PART I: PROJECT/PROGRAMME INFORMATION

PROJECT/PROGRAMME CATEGORY: Regular

COUNTRY/IES: Mauritania

TITLE OF PROJECT/PROGRAMME: Enhancing Resilience of Communities to the

Adverse Effects of Climate Change on Food

Security in Mauritania

TYPE OF IMPLEMENTING ENTITY: Multilateral Implementing Entity (MIE)

IMPLEMENTING ENTITY: World Food Programme

EXECUTING ENTITY/IES: Ministry of Environment in Coordination with

Ministry of Rural Development, Ministry of Social

Affairs and Civil Society Partners

AMOUNT OF FINANCING REQUESTED: US\$ 7,639,287 (over 4 years)

■ PROJECT / PROGRAMME BACKGROUND AND CONTEXT:

Three quarters of Mauritania's territory of about 1 million square kilometers is desert, and only about 10 percent is arable. It is one of the Sahelian countries that have been hardest hit by successive droughts over the past 30 years. Mauritania's Programme d'Action National d'Adaptation (PANA, National Adaptation Programme of Action, 2004) identifies pastoralism and agriculture as the most vulnerable sectors to climate change, and highlights that food insecurity could be exacerbated under a scenario of higher temperatures and more erratic rainfall (see below) due to lower quality and quantity of livestock and agricultural output.

With a Human Development Index (HDI) of only 0.433, Mauritania ranks 136th of 169 countries.² The poverty rate in rural areas was 59 percent in 2008, with 30 percent of the population living in extreme poverty³. The country has always been highly food deficient, producing only about 30 percent of its requirements. Twenty five percent of the rural population is food-insecure, and they are concentrated in the agro-pastoral zones in the south-east, which is the focus of the proposed project.4 Half of rural households lack access to safe drinking water.5

Forty percent of the population (estimated at about 3.3 million in 2011 and having doubled over the last 25 years) is younger than 14 years old. The overall weak population density varies widely between regions, with the largest concentrations found in the capital of Nouakchott, the port of Nouadhibou, and along the river Senegal in the south. The share of the urban population has increased from 3 percent in 1960 to 41 percent in 2010. This rapid urbanization ⁶ is spurred by an exodus from rural areas, where a combination of human and climate-induced factors and feedback mechanisms is leading to the degradation of the productive base for almost a third of the country's population. Nevertheless, because of population growth, the absolute number of nomadic populations has also increased in the last 25 years. There is also a higher percentage of women among these groups than in urban areas due to the migration of men in search of employment in the cities.

Climate Change Trends and Scenario

Mauritania's climate is dry, hot and windy, and thus severely exposed to the effects of desertification. Most of Mauritania receives very little rainfall at any time of year. The very southern edge, which reaches the Sahel, has a wet season (up to 200mm of rain fall per month) which is controlled by the movement of the Inter-Tropical Convergence Zone which oscillates between the northern and southern tropics over the course of a year. Variation in the latitudinal movements of the ITCZ from one year to another causes large inter-annual variability (see below). Most of the precipitation is concentrated between July and September and isolated storms are increasingly frequent, resulting in heavy rainfall in short periods and creating flash floods. At the same time, part of the southern edge can go without rain for a year or more.

Mauritania experienced long years of drought in the 1970s and 1980s which affected food security in key vulnerable areas. According to FAO, average rainfall dropped considerably from 30 to 60

¹ Government of Mauritania, National Action Plan – Combat against Desertification (PAN-LCD)

² UNDP, Human Development Report 2010

³ High-Level Task Force on the Global Food Security Crisis country visit report 24–29 January 2010

⁴ Mauritania Food Security Monitoring System report, June 2010,

⁵ WFP, Country Programme 2003 - 2010

⁶ An overall urbanisation rate of 2.9 percent has been established.

percent, depending on the agro-ecological area. This drop resulted in shifting the aridity limit further south, thereby reducing the amount of land suitable for agricultural production and also putting stress on sources of water for livestock. The 150 mm isohyet calculated for 1977–1987 was placed close to the location of the 250 mm isohyet of the 1941–1970 period – in other words, the desert had extended by an area of 150,000 km². A steady decrease of precipitation was observed between 1970 and 2000. Figure 1 shows how the bands of identical rainfall have moved about 200 km southwards between 1961 and 2001. In direct correlation with the observed reduction of rainfall, the desert has steadily advanced southwards.

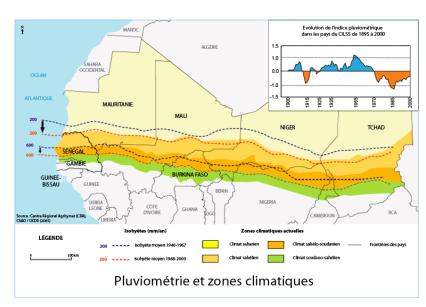
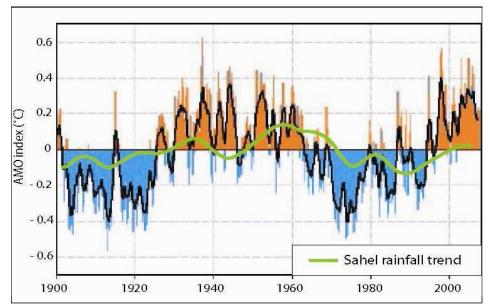


Figure 1: Movement of isohyets in West-Africa, Centre Regional Agrhymet (CRA, 2005)

Figure 2 depicts the Atlantic Multidecadal Oscillation index (AMOi), which measures the medium surface temperature of the North Atlantic, excluding the long-term tendency of a temperature increase due to global warming. The figure shows a close correlation between the AMOi and Sahelian rainfall.

Figure 2: Atlantic Multidecadal Oscillation

Α decrease in precipitation and persistent drought in the Sahel from the 1960s to 90s (Figure 2, green line) resulted from the concurrence of a warming trend in the equatorial Indian Ocean (shown inverse sign by the orange line) together with multi-decadal cooling of the North (blue line). Atlantic This concurrence of



events had not occurred during the previous 100 years of observation of sea surface temperatures (SSTs) and rainfall, suggesting that the drought could have resulted from anthropogenic influences. Equatorial Indian Ocean warming since the 1960s is consistent with the

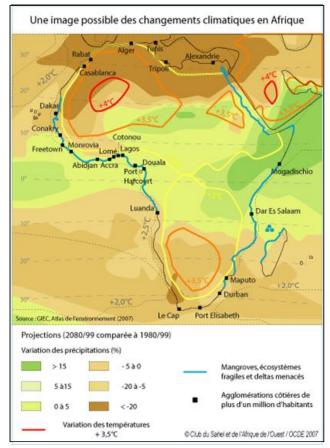
C

⁷ Centre Régional Agrhymet (CRA), CSAO/OCDE (2005)

expectation of planetary warming associated with the increased influence of anthropogenic greenhouse gases (Barnett et al. 2005; Du and Xie 2008). 8

The continued southward advance of the desert is more alarming because it has persisted even while medium-term climatic variations as a result of the ITCZ have meant less pronounced droughts since the beginning of the 1990s. This is because rainfall has not increased as it did in the comparable positive oscillation period between 1930 and 1960. This means that once the present oscillation recedes to levels comparable to the 70s and 80s, with an accompanying prolonged dryspell, a further acceleration of desertification can be expected

With respect to temperature, the UNDP Climate Change Country Profile shows that the average annual temperature in Mauritania increased 0.9°C since 1960 (an average rate of 0.19°C per decade) and that the rate of increase is faster in the hot and dry season, which is 0.34°C per decade. The mean annual temperature is projected to increase by 1.3 to 3.8°C by the 2060s, and 1.8 to 6.0°C by the 2090s. The range of projections by the 2090s under any emissions scenario is 1.5 to 2.5°C. The Figure 3: Africa CC scenario (OECF.



The Figure 3: Africa CC scenario (OECF, 2007)

projected rate of warming is faster in the interior regions of the country than in those closer to the coast. Projections show substantial increases in the frequency of days with above normal temperatures and nights which are below them. Mauritania's Second National Communication indicates that precipitation will decrease by at least 20 percent (see Figure 3). The results of

This ocean-influenced change in precipitation is a broader regional feature which has caused declines in monsoonal rains (June-September) and declines in rainfall during April-June at latitudes south of 10°N in West Africa (Giannini et al. 2008). This region comprises the source region of the Niger River which provides water for irrigation and secession flooding, allowing for agriculture in the central/Sahelian region of Mali where rainfall is limited. Therefore, changes in precipitation patterns can have an adverse impact on both rainfed and irrigated agriculture.

⁸

⁸ While Indian Ocean warming highlights the contribution to Sahel rainfall from the long-term linear trend expected from the increase in greenhouse gas emissions, the alternation of warm and cool decades in North Atlantic sea surface temperature emphasizes the influence of natural decadal variability (Knight et al., 2006; Ting et al. 2009). However, cooling of the North Atlantic may have also resulted in part from anthropogenic influence: as the atmospheric concentration of sulfate aerosols, a by-product of fossil fuel combustion, increased with industrialization so did the reflection of solar radiation back to space, a net cooling effect that partially counteracted the warming in the northern hemisphere (Rotstayn and Lohmann 2002; Chang et al 2010).

⁹ It has to be noted that the <u>overall</u> decrease of precipitation does not exclude <u>local</u> increases, which have been observed increasingly in past years, resulting in inundations of lowlying areas with poor drainage facilities.

different models that envisage more or less dry or wet scenarios suggest that precipitation should tend towards a decrease ranging from -65 to +28%

Climate Change Impacts

A downward trend in precipitation would be detrimental to agro-pastoral livelihood zones in marginal environments with just enough rainfall. Also of concern is the possibility that precipitation would occur less frequently but more intensely in these zones, leading to overall drier years with more flood events.

As recently as the 1980s, 70 percent of Mauritanians were nomads and subsistence farmers. In the past thirty years, recurrent droughts have forced many of these people to move to the cities. But cities are finding it difficult to cope with the influx. There is high unemployment and a severe lack of social services. Almost half of Mauritania's population, and 75 percent of the country's poor, still depend on agriculture and livestock. And these activities generate about a third of the country's GNP. For these reasons the Government has made it a priority to make rural livelihoods more resilient to the impacts of climate change. Mauritania's Programme d'Action National d'Adaptation identifies desertification and its impact on land and water resources - and their impact, in turn, on livelihoods and food security - as a key issue, highlighting that pastoralism and agriculture are the most vulnerable sectors in the country

Agricultural and herding practices have always been tenuous in the country's hot, dry climate. Rain-fed and "derrière barrage" cultivation are the main cropping systems and have long been exposed to variability in rainfall. Agricultural production systems are not advanced and there is still little or no use of fertilizer. Over thousands of years, pastoralists and farmers have developed adaptation strategies to cope with variations in the weather. These principally focused on moving to areas which were less hot and dry and still not overpopulated, and developing and protecting water resources. In recent years, agricultural diversification and temporary emigration and employment have been added as coping strategies.

None of these strategies are as robust as they used to be as a result of climate change. Climate change has further exposed unprotected soil, raised temperatures and dried out wells, and compromised land management practices that were at least marginally sustainable. Since 1968, the plant growth period has decreased by 20 to 30 days. It is estimated that since 1970 some 150,000 km2 of Mauritania has turned to desert with populations constantly retreating from areas becoming uninhabitable. As a result, there has been a reduction of livestock and a sedentarization of herds around large agglomerations. Animal diseases are on the rise and animal deaths are more common.

Degradation continues to be exacerbated by recurrent droughts, thus contributing to the expansion of the desert and reduction of cultivable area. As a result, more people are farming and herding on smaller pieces of land, there is increased competition between cropping and livestock, and farmers are increasingly using marginal soils that are sensitive to erosion. Wide scale sedentarization is reflected in the proliferation of villages along the transhumance axes and paved roads. And among and within these villages there is a widening disparity of wealth favoring those with the means to acquire land and livestock and further impoverishing crop and livestock farmers

¹⁰ Government of Mauritania, PAN-LCD

¹¹ Government of Mauritania, PAN-LCD

who sell to them during shocks. In short, traditional pastoralists are abandoning their nomadic lifestyle, selling their livestock and becoming destitute.

The average agricultural income is below the poverty threshold. Due to their sedentary nature, the systems associated with agriculture are vulnerable to the availability of pasture land. Although nomads have traditional access to these resources, there is competition and tension with other users. As a result, incomes are meager, forcing people to sell their animals at prices which don't allow them to purchase productive capital. Some cope by finding additional sources of income, often the cutting of tress for charcoal production. When all else fails, they migrate to the cities.

The overall effect on rural incomes and rural food security can be devastating. According to FAO, 12 domestic food production has declined over the past forty years. The production index 13 has fallen from 161 in 1969-71 to 97 in 2005-2007. This reduced agricultural output leads to reduced income for rural populations, thereby exacerbating poverty and decreasing their purchasing power to buy food. Poor rural households allocate up to 80 percent of their income to food; many have had to cut back on other expenses such as health and education, sell their assets and reduce their consumption of meat and dairy products. Acute malnutrition in children aged 6-59 months is 12.5 percent nationwide - well above the World Health Organization threshold – with peaks above 18 percent. 14 Choric malnutrition affects as much as a third of the population in the center of the country, and in the south east which is the target of the proposed project.

Government Commitment to Overcoming Barriers to Adaptation

Largely because of its precarious climate, Mauritania is one of the largest recipients of donor assistance in Sub-Saharan Africa. Agricultural and rural development initiatives have made up the bulk of support with the aim of stimulating the rural economy, improving agricultural productivity, promoting sustainable land management and improving food security. However, these and other interventions which fail to explicitly build the resilience of local populations to climate change and to overcome the barriers to adaptation are not likely to be sustainable.

The proposed project is being proposed by the Ministry of Environment and Ministry of Rural Development as a key element in the national adaptation strategy (PANA, 2004), which will be updated in part on the basis of information used and consultations carried out for the appraisal and launch of the project, as well as a response to the concerns expressed in the Government's Second National Communication. The project will build on the efforts of a number of earlier interventions which focused on natural resource management (see Section F), to more explicitly address climate change impacts on resource degradation and food security and the capacity of communities to plan for and mitigate climate shocks. The project also represents the Government's desire to make more concrete other core strategies, including the new Poverty Reduction Strategic Framework (2011-15),, the National Action Plan for the Environment (PANE). and the National Strategy for Sustainable Development (SNDD). These programs mark an important shift in the Government's approach in that they explicitly recognize the important role agro-pastoralist play as stewards of the environment and commit to building their awareness and capacity to take action, going beyond natural resource management to tackle the need for longerterm sustainability in the face of climate change.

¹² FAO. Food Balance Sheet Mauritanie 2005-2007.

¹³ FAO's agricultural production index shows the relative volume of the annual agricultural production compared to a base value of 100 in 1999-2001.

14 UNICEF, Standardized monitoring and assessment of relief and transitions (SMART), 2010

Critically, the Government recognizes the need through the proposed project, to break down existing barriers to adaptation, including: 1) lack of information at all levels on understanding and managing climate risks, 2) weak local and national capacities to develop climate change strategies and adaptation measures and ensure their dissemination and replication, 3) poverty and the lack of resources to invest in soil and water preserving assets at the community and household levels, 4) lack of alternatives to short-term, unsustainable coping strategies, and, 5) institutional fragmentation which results in the lack of a coherent strategy and projects that are complementary.

The Government understands that desertification and the southward expansion of the desert is not exclusively caused by climate change. Rather, it is the result of a number of interrelated factors, many of them human, in particular overgrazing and deforestation. ¹⁵ Figure 4 illustrates the mutually reinforcing connection of climate and human factors which the project intends to address.

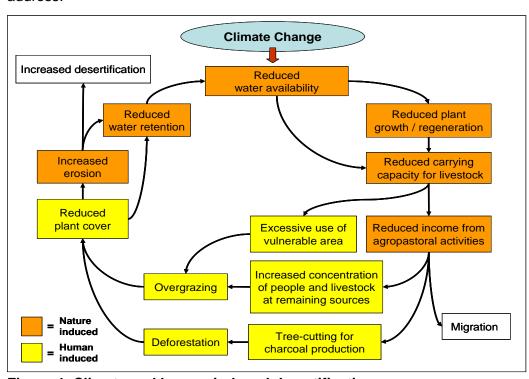


Figure 4: Climate and human-induced desertification

The project area extends throughout the agro-pastoralist zone in the south-east of the country (Figures 5 and Table 1) and targets 84,000 households which are the most food insecure and most vulnerable to climate change. 16 This group has the following characteristics: 17

They live on an average family plot of 1.3 ha, varying between 0.5 ha in pastoral zones and 2.4 ha for rain-fed agriculture. 18

13

¹⁵ Figure 4 and its explanation are based on Government of Mauritania, National Action Plan - combat Against Desertification.

¹⁶ The agro-pastoral east and south are Mauritania's most food-insecure areas, especially during the April–September lean season. WFP's 2009 food security assessment¹⁶ estimated that 21 percent of the population was food-insecure (9 percent severely food insecure and 12 percent moderately food insecure). 16 The highest food insecurity was found in the south-eastern regions: Hodh ech Chargui (48 percent), Assaba (28 percent), Gorgol (28 percent), Hodh el Gharbi (24 percent) and Tagant (17 percent).

FEWSNET, Mauritania Livelihoods Profile, USAID, March 2005.

- They possess only a few head of livestock, mainly goats, sometimes cattle.
- They do not have direct access to the Senegal River or other relatively abundant sources of water, as the low-lying lands in the vicinity of the river are occupied by densely populated villages.
- They are completely dependent on rainfall. They often live on marginal lands, in the immediate vicinity of steadily encroaching sand dunes
- They are asset poor, as established by the Food Security Observatory that assessed the prevalence of productive assets in the area. 19
- They depend strongly on small irregular activities, daily or seasonal employment provided by more affluent households (often for payment in kind such as milk from herded livestock), or seasonal or permanent migration of household members.
- In direct correlation with their poverty, they have an unacceptable level of food intake.²⁰
- They do not produce sufficient food for their own consumption and spend between 75-78 percent of their income on food.²¹ They are thus highly vulnerable to food price volatility.



Figure 5: Farming systems in Mauritania (PANA 2004)

Zone agro- écologique	Régions	Caractéristiques et situation de la sécurité alimentaire
Zone 1- Pastoral Nomads	 Majorité de l'Adrar, Hodh El Chargui, Tagant et Tiris- Zemmour Environ la moitié de Hodh El Gharbi 	 Zone la plus faiblement peuplée du pays. Pluviométrie insuffisante pour permettre les cultures. Pastoralistes exclusivement. Toutes les céréales et autres biens essentiels consommés doivent etre achetés, par la vente du bétail et des produits animaux et les gains du travail journalier (e.g. gardien du bétail des familles plus riches). Production laitière :aout-septembre (chameaux, bovins, ovins), décembrejanvier (caprins), février-mars (chameaux). Période de soudure : juin-juillet.

¹⁸ CSAO-CILSS. Food security profile Mauritania, April 2008; WFP, Comprehensive Food Security and Vulnerability assessment (CFSVA), 2006

²¹ WFP, Study of secondary data on food security in Mauritania, April 2011

WFP, Study of secondary data on food security in Mauritania, April 2011

²⁰ See for example Food Security and Nutrition Assessment 2009, WFP / Food Security Monitoring System

Zone agro- écologique	Régions	Caractéristiques et situation de la sécurité alimentaire
Zone 2- Agro- pastoralisme avec culture dans les 'wadi' et oasis	 Inchiri, Trarza Petite partie de Tagant et Tiris- Zemmour (Villes de Nouakchott et Nouadhibou) 	 Zone semi-aride à aride. Production de dattes profitables seulement à peu de ménages mais source d'emploi régulier. Vente de la récolte : aout-novembre. Elevage prédominant mais oasis et cours d'eau temporaires ('wadi') et proximité de 2 grandes villes cotières offrent un marché pour les produits locaux et une source d'emplois saisonniers et de transfers par les migrants. Récolte et vente des légumes, et récolte des céréales : janvier-février. Production laitière : aout-septembre (chameaux, bovins), décembre-février (ovins).
Zone 3- Traditional coasting fishing	Etroite bande cotière à l'ouest	 Zone faiblement peuplée. Profitabilité et stabilité des prises de poisson permettent aux pecheurs de subsister. Période de faibles prises : aout-octobre. Principales contraintes : distance des villes, des marchés et autres services.
Zone 4- Transhumant pastoralism	Petite partie de Trarza	 Ressources en eau insuffisantes pour les cultures mais paturages relativement bons. Proximité de l'axe routier entre Nouakchott et la ville frontalière de Rosso permet à plusieurs éleveurs d'avoir un réseau commercial de lait frais. Production laitière : aout-novembre (bovins) et juillet-septembre (ovins, caprins). Environ 1/5^{ème} des ménages ont perdu leur bétail et subsistent par le travail journalier autour des villes.
Zone 5- Agro- pastoral	 Majorité de Assaba, Brakna et Gorgol Environ la moitié de Hodh El Gharbi Petite partie de Hodh El Chargui 	 Large zone, considérée la plus pauvre du pays et la plus sujette à l'insécurité alimentaire. La plupart des ménages combinent cultures et élevage. Ceux dépendant davantage de l'élevage tendent à vivre mieux. De nombreux individus ont migré dans les villes suite aux désastres naturels (en particulier sécheresse). Récoltes : octobre-décembre (cultures pluviales) et janvier-mars (cultures de bas-fonds). Production laitière : aout-octobre. Migration pour travail saisonnier : février-juin. Période de soudure : aout-septembre.
Zone 6- Rainfed Cultivation	 Majorité de Guidamakha Petite partie de Hodh El Gharbi et de Gorgol 	 Zone la plus peuplée du pays. Principale zone de production des cultures pluviales sorgho et mil. Récoltes : octobre-décembre (cultures pluviales) et janvier-février (cultures de bas-fonds). Elevage favorisé par la proximité de paturages saisonniers au Mali et Sénégal. Production laitière : juillet-octobre et février-mars. Proportion importante de ménages avec des migrants saisonniers (vers les villes) et externes (nord Mali), principalement entre mars-juin. Insécurité alimentaire seulement dans les très mauvaises années. Période de soudure : aout-septembre.
Zone 7 – Senegal River Valley	Etroite bande incluant une petite partie de Brakna, Guidimakha, Gorgol et Trarza	 Zone la plus densément peuplée. Riz irrigué constitue la niche principale, mais compétitivité avec riz sénégalais non assurée et intrants couteux. Récoltes: juin-juillet (riz contre-saison), octobre-novembre (riz pluvial), et février-mars (céréales en zone de retrait d'inondations du fleuve). Production laitière (limitée): aout-janvier (bovins, ovins) et novembre-janvier (caprins). Compétition pour le travail saisonnier avec migrants provenant d'autres zones. Migration principalement entre mars-juillet. Dépendance des transferts de migrants urbains ou au Mali. Pauvreté répandue.

Table 1: Food security characteristics in the farming zones

Additional socio-economic characteristics for the agro-pastoralist zone can be found in Annex 2.

The project will focus on the regions of Adrar, Brakna and Guidimakha where more than 40 percent of households reported frequent difficulties ("often" or "always") satisfying their nutritional needs The project area is also where soil degradation in the country is determined to be "severe" or "very severe" in the entire project area (see Figure 6).

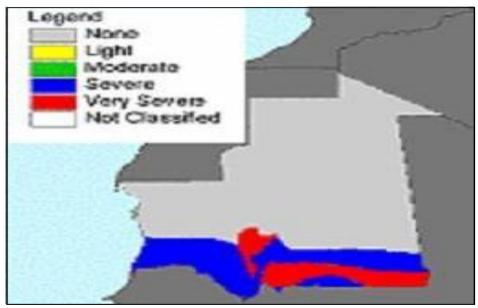


Figure 6: Degree of soil degradation (PANA 2004)

Adaptation in these challenging areas must go beyond business as usual, beginning with rooting the ownership of interventions in the communities - and particularly to women, linking community actions through support from technical agencies in the field, ensuring that there are institutions at national level that are creating a supportive policy and regulatory environment, and ensuring that the broader national strategy for climate change adaptation is informed by lessons that are emerging from the ground.

Breaking the barriers to successful adaptation will be challenging. Instilling ownership in very poor people, whose first inclination in the face of climate shocks is to sell assets, and often to migrate, will require a breadth and depth of presence in the field to raise awareness about climate threats and adaptation options and instill confidence that solutions can be found. Specialized knowledge in climate change cannot be confined within the meteorological office of the departments in charge of the environment. Regional delegations and representatives of the line ministries and agencies in charge must be trained and have the capacity and resources to service a large geographic area. Successful adaptation will require a distinct focus on the empowerment of women, who increasingly make up the bulk of the work force in these areas. And it will require a means to ameliorate immediate food insecurity in order give people incentives to adopt climate resilient strategies and practices. Finally, local people must feel that the authorities are supportive and treating them equitably. The current project demonstrates that the Government is confident of meeting these objectives.

■ PROJECT / PROGRAMME OBJECTIVES:

The project will promote enhanced environmental governance through ecological monitoring, the management and sharing of climate change knowledge, and the mobilization and involvement of communities to adapt to climate change and build resilient food secure livelihoods. These activities are a priority of the Government's decentralization plan and the accelerated implementation of national adaptation and environment protection strategies at the local level pursued by the Ministry of Environment and Sustainable Development (MEDD).

The project will support Government technical services and local NGOs to access, analyze and use climate-related information in combination with food security, livelihoods and vulnerability data, and to adequately support communities. Communities will be assisted in devising their own adaptation plans, and to implement them in a way that ensures the sustainability of the assets created.

The overall goal of the project is to increase the resilience and food security of communities to the impacts of climate change by providing them the information, organization, skills and means to improve the foundations on which their livelihoods are based.

<u>Component 1:</u> Support technical services and the communities they serve to better understand climate risks, their impact on livelihoods and food security,

and devise relevant and realistic adaptation plans and measures

Objective: Strengthen the capacity of technical services to access, analyze and

communicate information on climate risk to the environment, livelihoods and food security, and build community awareness and ownership for the

sustainability of interventions.

Component 2: Design and implement concrete adaptation measures to combat

desertification and improve food security identified through community

adaptation planning

Objective: Improve the long-term sustainability of the productive ecosystems required for

climate resilient food secure livelihoods.

Component 3: Diversify and strengthen the livelihoods of the most vulnerable population

by measures identified through community adaptation planning.

Objective: Increase the resilience and food security of communities and households

through livelihood diversification and sustainable use of natural resources.

PROJECT / PROGRAMME COMPONENTS AND FINANCING:

TABLE 2: EXPECTED RESULTS (OUTPUT BASED BUDGET IS IN ANNEX 1)

Project components	Outputs	Outcomes	Funding request (US\$) ²²	Other finance (US\$)
1. Support Technical Services and the communities they serve to better understand climate risks, their impact on livelihoods and food security, and devise relevant and realistic adaptation plans and measures	 1.1. Technical services strengthened to access and analyze climate change information in combination with food security, livelihoods and vulnerability information, and to monitor local development, and mobilize and support communities. 1.2 Strengthening of Government's threat, risk and vulnerability analysis capabilities by expanding current Vulnerability and Analysis methodologies to overlay climate threats and monitoring changes in landscapes using GIS technologies. 	Strengthened awareness, ownership and planning of adaptation and climate risk reduction processes at decentralized government and community levels	1,491,120	165,680

²² An expalantion of budget items is provided below following the description of the three project components.

	 1.3. Communities trained in climate change threats and adaptation measures which reduce vulnerability, in particular related to food insecurity. 1.4.100 villages, being clustered according to landscape, ecosystem and livelihoods, have prepared adaptation plans that are integrated into local development planning. 1.5. Identification of adaptation technology requirements such as integrated livestock water and cropping systems. 1.6. Community participation, in particular participation of women, in guiding decision making processes for project execution 1.7. 20 inter-village associations established and supported. 1.8. Monitoring system in place to track climate events in targeted areas. 1.9. Communities share success stories and lessons learned, including through the establishment of 4 community radio stations focused specifically on sharing information on early warning and 			
2. Design and implement concrete adaptation	adaptation management.2.1.1,500-2,000 ha of dunes fixated.2.2 1,000-1,500 ha of vulnerable zones protected.	Increased ecosystem resilience in	2,680,830	297,870
measures identi- fied through community adap- tation planning to combat desertifi- cation and improve food security	2.3 1,000-1,500 ha of community fuel wood forests planted.2.4 Water retention structures built covering approx 500ha.	response to climate change and variability- induced stress		

3. Diversify and strengthen the livelihoods of the most vulnerable population by measures identified through community adaptation planning	generation and areas. 3.2 4,000 technological technological trained agricultural technological tech	community cereal banks nical staff and community I and equipped for poultry nical staff and community I and equipped for I efficient stoves provided. munity members (mostly to build and maintain fuel	Diversified and strengthened livelihoods and sources of income for vulnerable people in the targeted area	2,385,378	265,042
Totals:			7,285,920	6,557,328	728,592
Project execution cos	sts	9.5 %	692,162	622,946	69,216
Management fee		7.0 %	510,014	459,013	51,001
Government contribution (10 %)					848,810
Amount of financing r	equested:			7,639,287	

Project Execution Costs

Project Manager	48,000
Project Office support staff	40,000
Vehicle and office equipment	60,000
Operational cost of Project Office	60,000
Travel	100,000
Regional teams	100,000
20 Motor bikes	40,000
Project Coordinator (WFP)	100,000
Project Monitoring and Evaluation	144,162
Total Project Execution Costs (9.5 percent)	692,162

■ PROJECTED CALENDAR:

Milestones	Expected Dates
Start of project	May 2012
Midterm review	June 2014
Project Closing	April 2016
Terminal Evaluation	October 2016

PART II: PROJECT / PROGRAMME JUSTIFICATION

A. Describe the project components, particularly focusing on the concrete adaptation activities of the project, and how these activities contribute to climate resilience.

Component 1: Support technical services and the communities they serve to better understand climate risks, their impact on livelihoods and food security, and devise relevant and realistic adaptation plans and measures

The component aims to improve the analytic and skills base of Government and NGO technical services at different levels in order to enable them to adequately mobilize and support communities to undertake their own analysis of climate change impacts and prepare specific adaptation plans – including harmonized plans for livestock, land and water management.

Most of the relevant Government plans and strategies require for their implementation as well as their sustainability technical guidance and structures that have the capacity to retrieve, analyze and use relevant and up-to-date information down to the local level. Furthermore, these services need to be able to adequately communicate with communities and provide the necessary mobilization as well as technical guidance. This is for example true for the participative management of land, water and forest resources foreseen by the national communication of 2008; the empowerment of the poor through their improved used of natural assets foreseen by the CSLP III; all five main themes of the National Strategy for Sustainable Development (SNDD); and the strengthening of the role and participation of national civil society and decentralized Government structures prioritized by the National Action Plan – combat against desertification (PAN – LCD) (see section II.D of the project proposal).

A crucial element of the proposed project is the strengthening of technical services that are responsible to carry out climate change and vulnerability analysis as well as reaching out to communities in order to help them use information and analysis to take well-informed decisions and prioritizations. Work with these services through technical assistance and – through the regional teams – with communities aims directly at strengthening national capacities of national and local stakeholders to obtain up-to-date and accurate analysis and build relevant and adequate adaptation measures based on this.

The component prepares the mobilization, local analysis and planning capacity and empowerment on which the identification of interventions made in Components 2 and 3, and the sustainability of those interventions, ultimately hinges.

Women and girls, most of whom live permanently in the project area, will represent more than half of the target group in carrying out this component.

1.1. Technical services strengthened to access and analyze climate change information in combination with food security, livelihoods and vulnerability information, and to monitor local development, and mobilize and support communities.

- 1.2 Strengthening of Government's threat, risk and vulnerability analysis capabilities by expanding current Vulnerability and Analysis methodologies to overlay climate threats and monitoring changes in landscapes using GIS technologies
- 1.3. Communities trained in climate change threats and adaptation measures which reduce vulnerability, in particular related to food insecurity
- 1.4. 100 villages, being clustered according to landscape, ecosystem and livelihoods, have prepared adaptation plans that are integrated into local development planning.
- 1.5. Identification of adaptation technology requirements such as integrated livestock water and cropping systems
- 1.6. Community participation, in particular participation of women, in guiding decision making processes for project execution

Training and awareness raising at technical levels and in the communities will be harmonized to incorporate climate change dimensions into current training programs and strengthen them. Government is presently establishing a new system of rural extension that encompasses training to optimize agro-pastoral production and community organization. At national level the plan will build on the participation of public and non-state actors (following the recommendations of the FAO study "Proposal for an approach to rural extension in Mauritania" carried out in 2010-2011). The plan will address the need to harmonize methods and approaches, strengthen coordination between various actors, and improve results. The plan is based on an organizational framework that considers the characteristics of different agro-ecologic zones, the density and spatial distribution of the population (including in terms of poverty levels) and the response capacity of the state at regional and local level.

The technical services include the Commissariat Sécurité Alimentaire, the technical services of the Ministry of Environment, the Ministry of Rural Development, the Ministry of Social Affairs, and NGOs at the local level through whom Government and development partners often work. These technical services will be supported to access and analyze up-to-date information from national and international sources on climate change as well as adaptation trends and experience; to interpret this information in terms of local impacts and options, and to support communities in the preparation of village adaptation plans which will inform local development planning. More information on the current status of the main technical services that will be supported by the project, including the size and level of coverage at the communal, regional, national levels will be provided in the full project document. About 200 technical staff at different levels will be trained under the project, including 30 engineers, 60 "techniciens supérieurs" and 110 "agents techniques". Training subjects will include more general aspects of natural resource management and inclusion of village adaptation plans into regional planning (and vice versa); and in particular the outreach and participatory work with villages. Specific technical issues will include all technical activities that will need to be supported by the technical services, e.g. dune fixation and fight against erosion; forest regeneration and management; irrigation techniques, apiculture; seed selection and conservation; etc. All training of technical staff will build on the joint approach and common standards promoted as an outcome of the recent FAO study on the state of technical extension services.

Crop and livestock farming are estimated to contribute only 20 percent to GDP, of which 5 percent is attributed to agriculture and 15 percent to livestock). Besides land degradation and difficult access to markets, one of the main underlying causes for the low productivity in the rural sector is the limited supply of productive services, particularly agricultural services.²³ A recent FAO study²⁴ on the state of agricultural extension in Mauritania found that demand and supply of the present agricultural extension services do not correspond to the actual needs formulated by producers

²³ Government of the Islamic Republic of Mauritania, project proposal "Support to the adaptation of agricultural production systems that are vulnerable to climate change", April 2011 ²⁴ FAO, Proposition d'un dispositif de conseil agricole en Mauritanie, 2011

and are not adapted to recent developments in the sector. The various improvements proposed all hinge on a strengthening of research, training and extension capacities of the services involved, as well as the improved cooperation and harmonization between different technical services. The work with technical services under component 1 will contribute to improve this situation by strengthening the analytical and reach-out capacity of among others agricultural services, as well as their cooperation with other technical services, e.g. environment, water, public works, etc.

A training module will be developed to help officials and communities assess local threats Local staff will develop and implement an awareness campaign to inform local officials and communities of the threats of climate change and potential adaptation solutions. The project management team will work with local communities, through participatory workshops, to ensure that community plans support priorities at the village level. These activities will give particular attention to the threats that climate change posses to production systems, water management and food and nutrition security. A gender approach will be integrated in all training and awareness campaigns.

The project proposes to work with a total of 100 villages. This scale takes into account the level of expected available resources and the estimated costs of foreseen project activities per village. Furthermore, this scale is of sufficient weight and provides a critical mass that can – to a higher degree than a pilot project – trigger "spontaneous replication" and establish good practices throughout the project area.

As traditional structures and authorities are organized by communities, it is crucial that communities are directly involved in the planning and implementation of activities; and that locally relevant decisions are taken at community level and with the involvement of the relevant community-level stakeholders. This being said, communities in the project area are in many cases interlinked by the landscape and ecosystem in which they are located, and not least through the mobility of pastoralists. Meaningful adaptation plans can thus not be prepared in isolation, but have to take such inter-community linkages into account. Project work with communities will therefore adopt a holistic, landscape-based approach. Clusters of inter-related communities will be formed during project preparation and through a participatory process lead by regional authorities and decentralized technical services, guided by ecosystem and livelihood criteria. This approach will not only allow a holistic planning process integrated into regional and local development planning, but also the required inter-village harmonization of community adaptation plans within a given landscape and zone of direct inter-relation.

It should be noted, that while specific outputs will still be produced at village level, the described landscape or cluster approach will allow important synergies, harmonization and cost-efficiency by carrying out a number of activities jointly for clustered villages. All training, mobilization and technical guidance activities under all three project components with the project villages are costed based on the assumption that villages will be covered in clusters, including on average 5 villages. By this, significant cost savings are ensured. The possible size of village clusters is limited by the vast distances between villages; and the need to ensure a high quality and effectiveness of activities. WFP and the Government are confident of finding further cost efficiencies as community consultations are undertaken on what real needs are during project appraisal.

The selection of villages where the project will intervene will be carried out by regional committees, which will comprise the Government's technical services at all levels, the Food Security Commissioner, and various community leaders and NGOs. These committees will ensure that project interventions are harmonized with relevant regional, departmental and community development plans. Selection will be based on food security and other socio-economic factors, natural resource degradation and potential for improvement, and presence of community structures to share knowledge and build and sustain the assets created.

Priority landscapes to be included in the project will be selected mainly in relation to their vulnerability and their significance for a region as a whole (with a view to establish good practice and spur replication). Villages will selected mainly following their relevance within a selected landscape – and not least their interest to participate. Before village clusters - and within them the individual villages - start working on the preparation of adaptation plans, technical services will determine regional priorities and establish the planning directives as required for regional harmonization, based on national strategies and priorities as well as on regional vulnerability analysis. For this, technical assistance will be provided (under component 1.1, 1.2 and 1.7).

Participatory workshops will be carried out by the Ministry of Social Affairs with the support of the Ministry of Rural Development. The institutional framework for community based planning will be strengthened in line with the Government's Poverty Reduction Strategic Framework. Workshops will be conducted, with a focusing on climate change risks, mitigation and adaptation solutions with consideration of both community livelihoods and ecosystem integrity and the services these ecosystems do or can provide. These workshops will result in increased participation of communities, in particular women, and the self selection of village leaders to take responsibility for the development of village adaptation plans. The articulation of these plans, and the identification of adaptation technology requirements, will determine the nature, size and distribution of activities implemented through components 2 and 3 of the project.

The training foreseen under component 1.3 aims at increasing the understanding at village level of climate change issues and potential adaption measures. This will create the basis for local discussions and decisions on the concrete adaptation plans. By content, this training will be more analytical and less hands-on. The activities under this sub-component will to a significant degree also include training of trainers at technical service level to strengthen the capacity of these services in their outreach and communication with communities. By contrast, training under component 3 will be highly pursuing a learning-by-doing approach. It will be directly related to the specific selected adaptation activities and will focus on villages and households understanding and mastering approaches and techniques as well as maintaining (repairing, improving and replacement) required physical assets.

The methodology for mobilizing communities will be based on the experience and best practice identified through a number of other projects (see section F below), which will be reviewed during the project inception workshop and continuing community level workshops. These will constitute an important element of the project knowledge management strategy. The responsible technical services will mobilize technical support to communities in a way which builds a long-term relationship with communities and ensures a continuous feedback loop.

At village level, the project will support the constitution of village committees which will organize local dialogue, oversee the development of local adaptation plans, and prioritize concrete interventions for each village that are harmonized within the landscape cluster.

A detailed description of the actors and processes in participatory planning and prioritization will process will be developed during project appraisal. A preliminary outline of the various tasks at different levels is shown below.

National/Institutional level:

- Conceptualization of climate change, food sovereignty, food security linkages
- Situation and threat analysis
- Identifying of priorities at the department and local levels
- Methodologies developed

Regional level:

Identifying of priorities at the department level

- Mobilization of technical expertise to guide community consultations
- Analysis and suggested prioritization of adaptation measures

Community/Village level (within clusters):

- Community awareness raising and consultations
- Village adaptation plan prepared and agreed
- Agreement on implementation schedules
- Sharing of information through village committees and Rural Development Associations

The project will establish a powerful system to capture and feedback lessons right from the start. Baselines will be established in all project areas; regular progress and monitoring reports will be prepared. These will be analyzed by the project coordination, and discussed at wide annual meetings assembling not only technical services and partners participating in the project in all regions, but also stakeholders from other, related projects (e.g. the IFAD/GEF .projects, the GiZfunded ProGRN project; etc. (see section II.F below). This way, any developments will be shared widely; successes and challenges will be discussed; and experiences with addressing these as well as recommendations for future approaches will be formulated in a highly participatory manner. This regular involvement of a wide array of stakeholders beyond the project itself will ensure that information and knowledge are managed well from the very beginning of the project, and that excellent communication is ensured at all stages. Regional teams (including the participating technical services) will be directly involved in the preparation, organization and follow-up to these annual meetings, which will further provide opportunities for learning by doing and strengthen the national capacity to communicate in an efficient and productive way with multiple stakeholders.

1.7.20 inter-village associations established and supported

Work with community clusters will also promote the strengthening of existing rural development associations and establishment of inter-village associations which will meet regularly, in particular to exchange information with regard to sharing land, livestock and water resources and resolving potential conflicts. Increased inter-village cooperation and harmonization will partly follow inherently from the joint work within clusters. Partly, it will require additional, specific work for the strengthening of inter-village associations will be required. These associations will also promote replication of successful interventions from one village to the next. Ecosystems and livelihoods in the project area are inseparable, and interventions, especially those relating to livestock management, must be managed in ways that cut across villages. In order to render local adaptation plans sustainable and resilient, inter-village associations will ensure the equitable use of resources within a landscape cluster.

1.8. Monitoring system in place to track climate events in targeted areas

1.9. Government and communities share information and lessons learned, including through the establishment of 4 community radio stations focused specifically on sharing information on early warning and adaptation management

Government has throughout its long-standing cooperation with WFP requested and received technical assistance to adopt vulnerability analysis methodologies, adapted to the local (national) context. The result of this work is an existing <u>national</u> approach which under the proposed project (component 1.2) will be further strengthened through the use of GIS technologies. The dissemination of real-time information through bulletins and radio constitute component 1.8)This work will be a crucial element of strengthening government capacity at decentralized level for analysis and guidance of the sub-regional and village level with respect to climate change and environmental developments. Improved analysis is required to support decision making at local and national levels. Tools will be developed to assist officials and communities to better

understand climate threats. Community early warning systems will be designed, implemented and maintained. These will be especially important for deciding on context specific adaptation investments based on local risks and hazards. Early warning systems will also help in updating climate related risk maps (hazards, vulnerabilities and impacts) and in refining socio-economic and food insecurity indicators.

Community learning and the sustainability of interventions that work need to be reinforced through good communication among and between communities. One proven and effective way of ensuring pro-active and empowering communication is through community-owned radio stations, where communities become active retrievers and distributers of information and insight. Community radios are not feasible in all settings however, and the project will during its inception phase carry out a study to analyze the legal and institutional framework, the technical feasibility, and the desire of communities set up radio stations.

Community radio is relatively cheap to establish, even if solid, modern technology is used. It can reach everyone within a radius of 70 – 100 km at low cost and in the local language. And it does not require further distribution systems or the literacy of listeners. Programs can be heard by people while they are going about their normal tasks. Multiple messages can be brought to communities, including information on prevailing market prices for their products. However, the most important messages will result from information developed in the project's food security analysis and early warning, and would include weather and seasonal climate forecasts. One long-term benefit of a community radio – which does not come at additional cost – is that programs are mainly prepared and sent by volunteers from the community itself. The radio, being fully owned and run by the community, becomes a driver of community empowerment and cohesion, and this contributes to the accountability for project results and sustainability in the long run.

The foreseen approach for the establishment and support to community radios corresponds to the recommendations of UNESCO's Community Radio Handbook. Radio stations are foreseen to run almost entirely on a voluntary basis. Costs included in the budget cover (1) a start-up study clarifying the legal, technical and social preconditions for community radios in Mauritania; (2) 4 locally recruited community mobilisers working about 2 months during each of the first 2 project years (indispensible to ensure full community ownership); (3) running costs (4) equipment and infrastructure for four radio stations; and (5) an international backstopper supporting the radio establishment and running process during the last 3 project years with altogether one work month per year. Running costs are estimated to be about 1,000 US\$ per month per radio, and cover costs of maintenance, electricity, communication and travel within the "catchment area" of the radio; plus a part-time coach for each radio who will be needed to support the main staff (volunteers) in their establishment of working routines, radio management, programme development, networking, etc. A more detailed costing of the radios output will be undertaken during project appraisal.

A number of activities under component 1 can be summarized under the modality heading of community mobilization. However, the thrust and purpose of the different sub-components is quite distinct. The total budget foreseen for this modality is just under 1 million US\$. The project plans to work with – at least – 100 villages, hence the approximate budget per village for community mobilization is about 10,000 US\$. This estimated cost is based on the experience that true community mobilization needs time, and repeated visits. In particular good community mobilization through the regional teams (including regional technical services) will require thorough training of trainers and capacity strengthening for their outreach to communities (included in this sub-component and budget). Not least, travel costs in Mauritania are high.

Climate information management and monitoring is included under several components, plus the M&E plan. A specific budget line of 150,000 US\$ is included under component 1.1 for this subject, but also other activities under this sub-component (strengthening of technical services) are relevant (e.g. infrastructure and equipment). Furthermore, the subject is included implicitly in component 1.9, but difficult to quantify in monetary terms there. Finally, information management and monitoring is also addressed by the project's monitoring strategy described in section III.C.

Institutional sustainability will be ensured through the close inter-connection between (a) the direct and decisive involvement of existing community leadership structures within all relevant project processes, reaching from cluster level vulnerability analysis and exploration of adaptation options to village level mobilization and prioritization, activity implementation and follow-up as well as harmonized resource management at village and inter-village (landscape) level; (b) strengthened technical services and enhanced regional planning (supported by multi-stakeholder workshops, training and equipment, and (c) direct involvement of the strengthened technical services (which will participate in the regional teams) in community mobilization and strengthening, ensuring adequate technical support to cluster and community-level planning, activity implementation and maintenance as well as - through accompanied "learning by doing" of the technical services - the continued capacity to provide this support after project termination. The interplay of these project activities will ensure that the existing leadership within communities - and, through the cluster and landscape approach and the formation of inter-village associations - among communities will have the awareness, willingness and capacity to ensure harmonious management of natural resources, lead the maintenance of created assets and of their ecosystem, and motivate and guide the replication of rehabilitation, protection and management techniques to additional areas.

<u>Component 2:</u> Design and implement concrete adaptation measures identified through community adaptation planning to combat desertification and improve food security ²⁵

Component 2 will promote climate resilience by protecting threatened resources from the effects of climate change, natural and anthropogenic (unsustainable coping strategies). The activities under this component are characterized by their fundamentally defensive character. The identification of activities is tentative, and based on well-tested and proven appropriate approaches and technologies. The balance of these intervention, their size and location, will be discussed and agreed upon as part of the community adaption planning workshops, and it may be the case that additional or alternative interventions will be proposed.

- 2.2.1,500-2,000 ha of dunes fixated.
- 2.3 1,000-1,500 ha of vulnerable zones protected.
- 2.4 1,000-1,500 ha of community fuel wood forests planted.
- 2.5 Water retention structures built covering approx 500ha.

Where communities decide that sand dunes threaten their productive assets, these well be fixated; where frequent wildfires threaten natural resources, communities can establish corresponding fire breaks through manual labor. Where soil erosion through water flows is a

-

Components 2 and 3 will enable communities and poor households to themselves implement the activities they have prioritized in their adaptation plans. The bulk of their work will be carried out through food or cash for work and for training. Importantly, activities will be carried out exclusively in the lean season, when food is scarce, household stocks are depleted and food prices are high. In the context of poverty which characterizes the project area, as well food insecurity which characterizes the households self-selected to participate in building physical works, compensation for labor is indispensible. The target population is constrained in using their labor in the productive season for anything but the preparation of next season's harvest. And people cannot remain in the project area during the lean season without a source of income. Their only alternative is to migratetemporarily or permanently in search of other income

problem, communities can invest in *diguettes* and water retention dams. These will not only slow down the flow of water, but also increase the availability of surface water, and as a result increase *decrue* vegetable production, as well as the infiltration of water into the soil where it can replenish underground reservoirs.

Desertification has led to a concentration of cattle in smaller areas, further threatening vegetative cover. Protected areas will be created where the grass and other vegetation cover can regenerate. Communities will learn that the planting of diverse species within such protected areas yields high benefits in terms of biodiversity and the possibilities for communities to maintain and strengthen their livelihoods. A challenge which will be addressed through the community planning exercise in Component 1 is linking the NRM elements of the project to pastoral migration and marketing, and in particular to exploring how pastoralists can get their livestock to market and up and down trekking routes.

Where identified as relevant and prioritized by communities, dedicated areas will be reforested with appropriate species to ensure a supply of fire wood. The sustainability of this supply will be supported by the national strategy to promote the use natural gas as source of energy in urban areas, which are presently the greatest user of wood from rural areas (in the form of charcoal). In addition, fuel efficient improved mud (and possibly other) stoves will be provided and alternative sources of income generation to charcoal production will be promoted under Component 3.

A number of photographs illustrating the results of dune fixation and the protection of vulnerable zones are included in Annex 3.

<u>Component 3</u>: Diversify and strengthen the livelihoods of the most vulnerable population by measures identified through community adaptation planning

This component is an important pillar in ensuring that communities and vulnerable households become less vulnerable, more food secure, and better able to pursue livelihoods that are in harmony and supportive of sustainable management of natural resources. Again, the specific balance, size and distribution of these interventions will be subject to deliberation in the adaption planning phase of the project. For all sub-components, the project will pursue a practical, handson approach. Where a livelihood diversification activity has been selected by a village and is found feasible in the specific village context, a number of different intervention types (and their combination) will be used to achieve the desired target of full community ownership and self-reliant sustaining of the activities in question. This will include training, coaching, asset investments and in particular learning by doing. With respect to investments, the project will ensure that the assets created represent the most appropriate choice of technology, allowing the desired production, storage and marketing outputs while being fully mastered by villages and households themselves. This will ensure future sustainability, including repair and replacement with local know-how and resources.

3.1 Approx 300,000 trees for revenue generation and food planted in protected areas.

The acacia sénégalaise is a plant on which the production of gomme arabique is based, and an important source of income. This resource has been depleted as a result of charcoal production. Simlarly, zizuphus mauritanica and balanites are important species for food security and income generation. The recovery of this resource in protected, community managed areas will restore an important traditional livelihood. Planting a variety of different, well adapted plants (to be identified

in dialogue with communities and national research institutes) will increase biodiversity in the project area.

All trees to be used will be well-adapted to climate conditions of the project zone. From *acacia* sénegal, it is possible to produce gum Arabic, which has multiple uses (food processing, textiles, medicine, water-proofing of roofs and walls, painting, etc.). There is a long-standing tradition of this production and the commercialization of various products. During the MDG fund WFP/FAO project (see section II.F), 400 trees were planted per hectare, in lots of 50 ha per village. The average yield per tree after five years is about 520 g per tree corresponding to 208 kg per ha and about 10 tons per lot (or village). Gomme arabique is sold at 500 UM (1.76 US\$) per kg. This means that a village can generate about 18,700 US\$ per year from a lot of 50 ha. The subcomponent foresees to plant 300,000 trees at a cost of 700,000 US\$. These would (at a survival rate of 100 percent, and if only gum arabic was planted) yield 156 ton of gum arabic which could generate about 275,000 US\$ per year. The initial investment would thus be earned back after only eight years (five years of growing, three years of harvesting).

Ziziphus mauritiana produces edible fruits (500 UM per kg), high-quality wood for furniture and medicine. This species is traditionally produced and traded at a profit.

Balantine aegyptiaca produces fruits that are traded in great quantities (for juices, traditional medicine, etc.) at 1,000 UM per kg. Its wood is commercialized for construction and tools. This tree is highly appreciated for its economic value.

3.2. 4,000 technical staff and community leaders trained in livestock management, agricultural techniques and water utilization.

3.3. 5,000 technical staff and community leaders trained and equipped for plant/seed multiplication.

Training in moving, phasing, animal health care, respect of protected areas, provision of fodder buffers etc. will increase the resilience of highly vulnerable, poor households who depend on a few head of cattle or smaller animals and will enable them to sustain livelihoods without depleting natural resources.

The training in more efficient agricultural techniques and water management (e.g. Irrigasc²⁶), coupled with provision of adequate seeds, will allow communities to increase food and revenues derived from the land. Improved rain-fed fields are an example of better utilization of water resources, as are plant multiplication and vegetable gardens using 1m² tables which produce high yields, and provide income for women's groups with minimum water use.

3.4 Approx 50 community cereal banks established.

Village cereal banks already exist in some villages and have had success. They can provide a crucial food buffer for vulnerable communities and in particular can serve to stabilize food prices during the lean season. In selected villages, the need for, potential benefit, and functioning of village cereal banks will be analyzed. Where there is a good potential for cereal banks where they do not exist, or if existing banks do not function properly, the reasons for this will be analyzed with the aim of determining whether the project should establish a bank or improve its functioning.

3.5 6,000 technical staff and community leaders trained in poultry development.

Poultry has been identified as a high-potential activity for climate change adaptation in the target area. Chicken are inexpensive and thus offer a good alternative to cattle for the poorest

-

²⁶ See for example at http://www.irigasc.net/

households. Chickens also do not deplete natural resources in the same way as goats or cattle. On the contrary, they can increase the fertility of the soil through the "chicken plough." Finally, with chickens, poor rural households can increase their consumption of meat and diversify their diet.

3.6 1,000 technical staff and community leaders trained in apiculture (beekeeping).

Apiculture can boost yields from plants depending on pollination, and can serve as a substitute for fertilizer, which is expensive and therefore not used. Where apiculture is feasible, a conscientious, sustainable culture of bee-keeping can be pursued at low cost and with local means. Beyond significantly increasing agricultural yields and providing income to beekeepers "renting out" bee families to agriculturists, it can also form the basis of up to 300 bi-products derived from honey and wax which can help diversify livelihoods.

Beekeeping is hardly practiced in Mauritania. Some small-scale traditional collection of honey is practiced by villages, mainly in the area bordering Mali. The harvested quantities are traded in the rest of the country by small traders. There is a strong demand for honey on the Mauritanian market, as it is used for multiple purposes (food and food supplement, traditional medicine against ulcers, bronchitis, allergies, etc.). While there are no exact figures, the annual national demand is estimated at 500 tons, of which only 5 per cent are covered by national production. A kilogram of honey presently costs 3,000 UM (12 US\$). There seems thus to exist a large commercial potential for increased and intensified apiculture in Mauritania, in addition to the agricultural benefits that can be derived from improved pollination. The project will pursue an incremental approach, testing methods and adapted tools and low-cost technologies as well as different products and their commercialization before a wider scaling up will be promoted.

3.7 30,000 fuel efficient stoves provided.

3.8 2,000 community members (mostly youth) trained to build and maintain fuel efficient stoves

The project proposes to promote the mass construction of fuel efficient stoves in all participating villages. To secure sustainability, it is envisaged to focus on mud stoves specifically designed to correspond to local habits. Studies have shown that such stoves, which can be built entirely from material that can be found in the project area free of charge, can save up to 50 percent of fuel wood. Work will be carried out by youth groups trained under the project. The saving in monetary and labor terms that households can expect from these stoves will ensure that they will be ready to invest in paying the youth to build and later on maintain the stoves. This way, it is expected that multiple, sustainable benefits will be achieved: households will save expenses, the pressure on fragile wood resources is reduced, and young people can gain an income. The provision of fuel efficient stoves_will thus directly contribute to the more efficient use of natural resources and save household resources and labor (see Component 2). Building and repair of mud stoves and other local material can also constitute an important means of income, especially for young people. The provision of such stoves, initially promoted through food for work, will be combined with on-the-job training for youth and others.

Component 3 is a critical pillar for the sustainability of the project. Without alternative, sustainable coping strategies, the protection of areas against overgrazing and deforestation cannot be sustained. For example, any gains from increased water retention would soon be off-set by an influx of additional livestock owned by more affluent people (in urban centers and in irrigated zones). And while some poor agro-pastoralists would gain employment in caring for these animals, their incomes would be meager and temporary as the process of erosion would not be abated. Indeed, it is this pattern that is now taking place in the project area and which the proposed project seeks to ameliorate.

The project aims at supporting communities in the creation of sustainable assets. This means that all physical assets created under the project will be designed in a way that they are sufficiently simple and cheap to be repairable and replaceable by communities with their own knowledge, skills and resources. The financing of sustaining these assets will be secured in different, complementary ways:

- (a) partly, the assets created will allow communities to directly raise income, e.g. by selling fodder from protected zones, levying a contribution for picking fuel wood from community forests, etc.
- (b) partly, the benefits derived from these assets e.g. dune fixation, fight against water erosion, etc. are so tangible and significant that communities are enabled to raise any required resources for the protection and maintenance of these assets from its members either on an ad hoc basis or through a community maintenance scheme /fund;
- (c) partly, the income that can be raised by households through the IGAs under component 3 will ensure a higher level of financial resources and a greater presence of manpower in the villages that can contribute to the maintenance of created assets.

By contrast, the <u>scaling-up</u> of project investments is not foreseen to be financed through mechanisms developed under the project. Such scaling-up will need to be promoted by Government – not least through the strengthened decentralized technical services, but also with the help of a certain level of funding. To some extent, spontaneous scaling-up can be expected where other (non-project) villages directly witness the benefits derived from e.g. protective assets and manage to generate their own resources (in particular labor) to replicate such assets (potentially with the support and technical guidance from decentralized government services); or where project villages by their own means increase the assets created under the project using their own resources and the know-how acquired through the project.

Cash and food for work or for training programs are foreseen under both component 2 and 3. They will enable communities to make the investments required in creating assets (physical, skills, etc.) that will reduce their vulnerability and help them adapt to climate change. These programs will last between one and three months during the lean season, when the lack of other employment opportunities and of available food would otherwise force parts of the productive population to migrate. Work and training programs will be phase so as not to interfere with any other agricultural, livestock or forestry related activities required by the population during that time.

Vulnerability analysis will help determine the exact zones where these programs will take place (identification of village clusters, see clarification to CR 1); the exact period of time when programs will be carried out; and the criteria for the selection of participating households (asset poor, no alternative income, etc.). Specific selection criteria will be determined through a participatory process with the communities themselves, who will also be directly involved in the selection process and work organization.

The budget of the proposed project was elaborated with the help of standard costs for technical assistance to technical services (5,000 US\$ per work month, including travel costs); community mobilization (which includes training of trainers to technical services) of 5,000 US\$ per month (budgeted at ½ a month per village); establishment of village associations (budgeted at one month for each of 50 villages); guidance of physical works and provision of training through the regional teams (3,000 US\$ per month including travel costs); provision of non-food items (equipment, infrastructure, etc.) of technical services (15,000 US\$ for each of 10 regions) and for villages (5,000 US\$ for each of 100 villages), etc. These standard costs are oriented at the

average cost of the activities foreseen, as experienced by WFP's long-standing work in the country and its cooperation with civil society implementation partners.

Costs of food for food for work rations were calculated using (a) the established food rations for a month of work provided; (b) the estimated number of households participating in each of the foreseen programs; (c) the number of months worked by each participant; and (d) the approximate price of food per ton up to the beneficiary.

Component 3.1 (tree planting): in each of the 100 project villages, 35 participants will work for 3 months, receiving food costing at 28.8 US\$ per month, totaling 302,000 US\$. Cost of animation (½ month per village) is estimated at 3,000 US\$ per month including travel in 100 villages, total 150,000 US\$. The cost of non-food items (including purchase of trees) is estimated at 2,500 US\$ per village, totaling 250,000 US\$.

Component 3.2 (training of technical staff and community leaders in water management, agric. techniques): 40 participants per village in 100 villages to be trained for one month each, receiving food-for-training costing 14.4 US\$ per month (total: 56,700 US\$); cost of training one month per village @ 3,000 US\$ including travel costs, total 300,000 US\$; an estimated 1,250 US\$ per village for hardware (125,000 US \$).

<u>Component 3.3</u> (training in agro-pastoral IGA (including TOT): 50 community members per village trained for one month each, receiving food valued at 72,000 US\$. Cost for training and hardware is the same estimate as for 3.2 (300,000 US\$ + 125,000 US\$).

Component 3.4 (Community Cereal Banks): 50 CCB-bank participant households in 50 participating villages receive a food subsidy worth about 78 US\$ each, total 195,000 US\$; community sensitization (half a month per village) @ 3,000 US\$ including travel costs, total 75,000 US\$; and infrastructure / equipment costs of estimated 5,000 US\$ per bank, totalling 250,000 US\$.

As the budget is based on a number of estimates and assumptions, some items may be budgeted unnecessarily high. For example, the proponent agrees that for the establishment of inter-village associations one work month may be required not for each of the participating villages (50), but rather for each of the expected <u>associations</u> (20). However, it is expected that savings under one budget item would – at least partly – be off-set by a corresponding under-budgeting of other items (e.g. food prices might increase significantly). Furthermore, it is foreseen that any budgetary surplus would be used to scale up the project by including additional villages, further strengthening of technical services and increasing outputs.

The complete budget to be included in the full project proposal will be based on real time prices at the time of project appraisal.

A full budget with all standard prices and calculations can be provided if requested, either as part of the concept note or of the full project proposal.

With regard to the sustainability of income generating activities, important lessons from previous interventions, including the UNDP7GEF Conservation of Biodiversity project, will be examined and shared with stakeholders (in particular with the Inter-Village Associations) during project appraisal and this will inform the development of a full project document. Market feasibility studies will also be undertaken during appraisal to cover a range of income generating activities. These studies will include the availability and location of markets and linkages between markets, factors influencing demand and prices, and the availability of supplies and equipment, including transportation.

The full project document will also suggest what additional capacity building among communities and technical services may be needed to fully exploit income opportunities, and it will explore the feasibility of a micro-credit scheme to further enhance economic sustainability. For the realization of outcomes in Component 3, it is recognized that capacity building efforts cannot only focus on technical and manager, but that the generation of skills in business development, especially among community leaders, will be essential.

B. Describe how the project provides economic, social and environmental benefits, with particular reference to the most vulnerable communities.

Table 3 identifies the expected economic, social and environmental benefits of the proposed project.

Table 3: Expected economic, social and environmental benefits

	Economic benefits	Social benefits	Environmental benefits
Vulnerable households	 Secured agricultural revenues through protection of land and retention of water Stabilized food prices through community cereal banks Employment opportunities, short-term through food or cash for work, medium- and long term through more diverse and less vulnerable sources livelihood bases 	 Reduced impact of climate hazards on food security and livelihoods. Improved nutrition, resulting in improved health of family members Increased solidarity and mutual help through various groups Reduced "push"-factor forcing young household members to migrant and depriving the household of needed labour force 	Increased biodiversity will provide access to additional flora and fauna both for food, income and medicinal purposes
Communities	 Reduced immediate threat from sand dunes and erosion Increased agricultural productivity and output Increased market access Increased food security through cereal banks 	 Reduced risk of conflict through natural resource management and inter- village associations Increased social cohesion and empowerment through management committees and community radio 	 More efficient and sustainable use of land and water resources, reducing their depletion and the risk of conflict Increased protection against desertification and degradation
Region	 Greater food production and security Stabilisation of local production and maintenance of local contingency stocks 	 Reduced migration from the area, in particular of youth who will have renewed prospects of healthy livelihoods. Reduced risk of conflict 	 Reduced desertification Greater biodiversity, resulting in greater resilience and decreased vulnerability Sustainable management of natural resources

р	>	Reduced dependence	>	Greater capacity of	>	Greater in-depth
and		on food inputs from		technical services		understanding of the
ent		abroad		A knowledge base is		interplay between climatic,
		Reduced dependence		created from which		environmental and human
Governm partners		on imports and		positive experience can be		factors influencing the
er ine		international prices		identified and replicated		sustainable use of natural
art art			>	Reduced pressure on		resources
<u>ი</u>				urban areas		

The number of beneficiaries by output is provided in Table 4 below.

TABLE 4: PROJECT BENEFICIARIES BY OUTPUT

			participant	s / households	Direct b	eneficiaries
Componer	nt	Output	per output	per component	per output	pe componen
-		Technical services strengthened to access and analyze climate change information, to monitor local development and to mobilize and support communities	230		230	
		Strengthening of Government's threat, risk and vulnerability analysis	100		0	
	Support technical services and	Communities trained in climate change threats and adaptation measures which reduce vulnerability, in particular related to food in security	3.000		0	
	communities to understand	100 villages have prepared local adaptation plans	2.000		0	
1	climate risks and	Identification of adaptation technology requirements	0	10.610	0	5.410
	devise relevant and realistic adaptation measures	Community participation, in particular participation of women, in guiding decision making processes for project execution	2.000		2.000	
		20 inter-village associations established and supported	1.000		1.000	
		Monitoring system in place to track climate events in targeted areas	2.100		2.000	
		Government and communities share info and lessons, including through the establishment of 4 community radios	180		180	
Combat		1,500 - 2,000 ha of sand dunes fixated	4.500		22.500	
0	desertification	1,000 - 1,500 ha of vulnerable zones protected	6.000	40.500	30.000	07.500
2	and erosion of	00 - 1,500 ha of community forests established 4.500		22.500	97.500	
	productive zones	Water retention structures built covering approximately 500 ha	4.500		22.500	
		300,000 trees for revenue generation and food planted in protected areas	5.250		26.250	
		4,000 technical staff and community leaders trained in livestock management, agricultural techniques and water utilization	4.000		20.000	
Diversify and	Diversify and strengthen	5,000 technical staff and community leaders trained and equipped agro-pastoral IGA, including plant multiplication	5.000		25.000	
3	livelihoods of the most vulnerable	50 community cereal banks	2.500	54.350	12.500	271.750
	population	6,000 technical staff and community leaders trained in poultry development	4.000		20.000	
		1,000 technical staff and community leaders trained in apiculture	1.600		8.000	
		30,000 fuel efficient stoves built	30.000		150.000	
		2,000 community members (mainly youth) trained to build an maintain fuel efficient stoves	2.000		10.000	
otal:		8.	4.460	37	4.660	

Participants are the people who are being trained or carrying out project activities. Direct beneficiaries include all household members benefiting from food or cash. At an average household size of five people, direct beneficiaries (individuals) are five times the quantity of participants (households). This calculation does not apply for activities under Component 1, where participants are not compensated.

Indirect beneficiaries are all those who benefit from the assets created by the project. These include the populations of (at least) 100 villages covered by the project; and in principal all populations covered by strengthened technical services which will work with additional villages (more detail on targeting will be provided in the full project document).

Discussions with villagers revealed that a huge benefit of the proposed interventions will be social cohesion, which is hard to quantify yet indispensible for the sustainability of assets and the resilience of ecosystems and communities. While most of the proposed interventions promote cohesion, community participation in planning, the empowerment of village associations, and the establishment of community radios play particularly important roles.

C. Describe or provide an analysis of the cost-effectiveness of the proposed project.

The principal alternative that large numbers of people living in the project area have chosen in adapting to the impacts of climate change has been to migrate in search or permanent or temporary employment. Today, however, the ranks of the urban poor are rapidly swelling as employment and income opportunities are scarce. And opportunities to emigrate and find employment abroad are becoming increasingly limited (not least due to European countries' economic difficulties in the wake of the global economic crisis) and are often dependent on illegality, including life-threatening human trafficking.

Furthermore, Mauritania's coastal cities of Nouakchott and Nouadhibou have offered no certain refuge from the perils of climate change. Originally planned as a modest administrative centre, Nouakchott has mushroomed into a capital of uncertain population. In the absence of urban regulations, up to one million people may have settled on the flood plains. As the sea level rises and natural sand dune defenses crumble or retreat, most of the Nouakchott region has been assessed to be at serious risk of permanent inundation within a generation. Beyond the city, the coastline is threatened with flooding, salt intrusion and loss of wetland biodiversity. And while fishing and marine livelihoods have in the past contributed over 12 percent of Mauritania's GDP, this sector has diminished in value in recent years. (The presence of high technology European trawlers is a principal cause but rising sea temperature is known to affect breeding and habitat of local fish stocks.)

Ultimately, rural ecological services will not recuperate, and the productive potential of the countryside will not be realized, as long as the fundamentally unsustainable exploitation of natural resources continues. Perversely, migration deprives the country of a valuable labor force (not to mention a political constituency) required to maintain potentially productive systems.

The project also represents a cost-effective option because it tackles the natural and anthropogenic barriers to addressing unsustainable resource use. Technical services, which have always been in limited supply, will be strengthened; investments, which have often been directed form the top down, will be prioritized and managed by communities themselves; the resolution of conflicts over land and water resources will be rooted in improved community organization and cohesion between villages; working capital, which as always been in short supply, will be provided through the project, including through food and cash for work; and a highly degraded natural resource base will be rejuvenated and sustained to support economic and food security.

The sustainability of project activities will be promoted through their initial identification and ownership by communities and the support to broader and more diverse (and thus less vulnerable) livelihood bases for the most vulnerable population, enabling them to refrain from unsustainable coping strategies which would lead to further resource degradation and food insecurity. The favorable rate of return on investments, which will secure future financial sustainability of assets created, was described in section II.A above. Economic sustainability in particular will be further enhanced through market feasibility studies and the development of production planning and commercialization strategies during project appraisal as well as business development training as part of the project itself.

All processes leading to decisions at village level will be highly participatory: no assets will be created that are not prioritized and would not be sustained by the beneficiaries. Such an approach will build on WFP's experience as well as that of its partners. Applying lessons learned and combining best practice identified from relevant projects will avoid repeating past mistakes.

Where functioning markets exist, the project will use cash-based support modalities to further increase cost efficiency. The cycle of unsustainable coping mechanisms cannot be broken without offering short-term sources of income and food security. In this way, medium- and long term alternatives to unsustainable sources of income (overgrazing, deforestation, etc.) will be secured through income generating activities.

Concerning the implementation area, neither a village nor a landscape approach would be optimal in their pure form. The merit of a village approach lies in the full participation and ownership of the village itself, as well as in the scale of projects that can be fully mastered by the villagers. By contrast, a landscape approach allows a larger view, greater harmonization and efficiency. The proposed project foresees to pursue a combination of both approaches by clustering villages in larger zones within the participating regions. This way, a certain economy of scale as well as inter-village harmonization will be achieved.

The activities under the three components will be co-located. This will promote operational efficiency and facilitate efficient and effective monitoring. The approach will also lead to the creation of models which are expected to be replicated in the project area and beyond.

Individual interventions will be carefully costed with community involvement- including the costs of depreciation and eventual replacement - before decisions are taken on implementation. In this way low-cost, appropriate technologies and methodologies will be prioritized. These will require relatively low material investments and yield a comparatively high return, while being more accessible for community understanding and appropriation. Apiculture, community radios and village cereal banks are well known examples of low cost interventions with potentially high returns.

D. Describe how the project is consistent with national or sub-national sustainable development strategies, including, where appropriate, national or sub-national development plans, poverty reduction strategies, national communications, or national adaptation programs of action, or other relevant instruments, where they exist.

The proposed project directly contributes to the objectives, and supports the implementation infrastructure of key Government policies and programs aimed at achieving sustainable growth and adapting to the impacts of climate change.

The **Second National Communication of 2008** identifies the need for populations to adapt to climate change-induced biodiversity loss, reduction of agricultural production, soil degradation, and impoverishment by emphasizing 1) participative land, water and forest management, 2) in particular, the establishment of green belts, and 3) income-generating activities.

The review of the implementation of **Mauritania's Strategic Framework for Poverty Reduction 2005-2010**²⁷ found that, during the period under review, environment and natural resources continued to decline due to climate change, socio-economic development and population growth. The decline of ecosystems has predominantly affected the rural population and the reduction of biodiversity has significantly limited their income-generating potential. The review recognized that the impact has been most severe for the poorest.

In part as result of the review, Mauritania's **Poverty Reduction Strategic Framework (CSLP III) 2011 – 2015** includes in its vision of for the year 2015 (as two out of five overarching priorities) access to basic nutrition and productive use of a healthy natural environment.

The CSLP III will be implemented through four main axis of action:

- 1. Accelerated economic growth
- 2. Capitalization of growth and productivity potential for the poor
- 3. Development of human resources and access to basic services; and
- 4. Promotion of institutional development based on good governance and participation of all stakeholders

The second axis envisages the integration of natural resources in the productive tissue of the national economy. The approach explicitly links environmental sustainability and growth for the benefit of the poor. The strategy for promoting natural capital focuses on empowering the poor through their improved use of natural assets. This priority will be addressed in Component 2 and 3 of the proposed project.

CSLP III is also explicit that the fight against climate change and the sustainable management of the environment are major pillars of governance in Mauritania. Specific objectives in this regard include mainstreaming climate risks and sustainable management of land and natural resources in development strategies and programs, improving environmental governance at decentralized levels, and strengthening of national capacities in monitoring the effects of climate change. These priorities will be addressed through Component 1 of the proposed project.

Mauritania's **National Action Plan for Adaptation (PANA, 2004)** consists mostly of a series of prioritized concrete projects. These were established by calculation, applying a number of criteria, including distribution between different ecosystems and productive systems according to their contribution to GDP. Projects were identified by technical experts in 18 areas. Most of the activities proposed by the present project are related to those prioritized by the PANA, including water retention, increased aviculture, improved agricultural techniques and community fuel wood forests. However, the PANA is not a strategic document and does not provide strategic orientation. A review of the PANA will be undertaken in 2011/2012 and will be informed through the appraisal and consultation process of the proposed project.

The **National Strategy for Sustainable Development (SNDD)** of 2006 places people at the centre of decision-making, with the priority of satisfying the needs of the poorest and most marginalized groups. It pursues five main themes:

• Strengthening institutional and political structures to more effectively manage the environment and natural resources;

²⁷ Cadre Stratégique de Lutte contre la Pauvreté 2011-2015

- Promoting sustainable access to basic services as a means of poverty reduction;
- Promoting integrated and participatory management with the aim of more efficient use of natural resources;
- Managing the local and national environment in accordance with international conventions;
 and
- Establishing financing mechanisms for implementation.

The National Action Plan – Combat against Desertification (PAN-LCD) pursues the general objective of ensuring sustainable development within the framework of the CSLP. It focuses on seven priority areas, including:

- Strengthening the role and the participation of civil society and of decentralized government structures;
- Improving agricultural production in rural areas and ensuring its sustainability (by e.g. improving agro-silvo-pastoral practices);
- Promoting the decentralized, rational and sustainable management of natural resources.

In light of high unemployment rates, particularly among youth, the Government has launched the "Solidarity 2011" program. The environment component of the program includes four components - the regeneration of acacie sénégalaise plantations which allow the production of gomme arabique; the fixation of dunes; and the restoration and protection of degraded and threatened soils - which the proposed project will build on.

The Government's commitment to Solidarity 2011 underscores its conviction that payment for work schemes, of the kind which will be utilized in the proposed project, can promote sustainability and lead to self-sufficiency.

E. Describe how the project meets relevant national technical standards, where applicable.

Project appraisal will consider quality programming standards based on the Government's norms and standards for different sectors. The necessary safeguards will be followed and incorporated into the project design. The proposed interventions will adhere to all national technical standards that are in force, particularly those relating to land use, livestock management and water management. The project will also identify gaps in appropriate sector technologies aligned with adaptation needs and identify possible solutions including sources of technical assistance and transfer modalities.

Where relevant, environmental impact assessments will be carried out.

The standards, models and procedures for community involvement and ownership will be based on best practice derived from earlier projects and agreed upon with Government.

F. Describe if there is duplication of project with other funding sources, if any.

There is no duplication with other sources of funding. However, synergies and joint learning will be possible in relation to several other projects. Three projects that are related to parts of the proposed project are now in their last phases: the German-funded "Management of Natural Resources Programme", the World Bank-funded "Community Rural Development Project", and the Spanish-funded MDG-Fund project carried out jointly by WFP and FAO. The IFAD/GEF projects "Support to the adaptation of agricultural production systems that are vulnerable to climate change" and "Participatory Environmental protection and Poverty Reduction in the Oasis

of Mauritania" have a partial overlap of terms of targeted project areas and intended results. Other projects that are on-going or entering a second phase will provide valuable support and lessons.

The present proposal builds on the lessons learned from these projects and will apply best practices extracted from them. However, the present project goes beyond these projects in focusing on the primacy of community-based initiatives (within selected landscape clusters) for natural resource management and livelihood development in the context of climate change.

Natural Resource Management Programme (ProGRN). The second phase of the ProGRN ran from 2008-2010 with a budget of \$9.6 million. The program consisted of four components: 1) Advice on environmental policy, 2) Decentralized management of natural resources in Guidimakha and Hodh el Gharbi regions, 3) Management advice for the National Park of Banc d'Arguin; and, 5) Strengthening the coherent support to the environment sector. A new phase of the ProGRN with the same components and a similar budget began in 2011. The first two components of the project will feed directly into the appraisal and implementation of the proposed Adaptation Fund project.

Community Rural Development Project (PDRC). The World Bank-supported PDRC ran from 2004 to 2010. It focused on community-based rural development by supporting the formation and legal registration of more than 800 Community Development Associations in 10 regions of the country; transferring about \$3 million to more than 270 these associations for the implementation of community-level investments (schools, health centers, markets, rural roads, etc.); training about 200 facilitators who could assist the associations in the development of their local development plans; providing institutional support to different agricultural and other technical Government services. The present project will directly build on the achievements of this project, involving the functioning community associations and trained facilitators in the project area.

Spanish-funded MDG Project. This project, ending in 2011, brought together a number of ministries, WFP and FAO, and NGOs in an effort to develop models for community-based protection and regeneration of land through dune fixation and reforestation. The PAN-LCD found that the project's decentralized and participatory approaches have produced good results, and the experience is one reason for the approach proposed in the current Adaptation Fund proposal. *The proposed project will (a) apply the models of community outreach tested by the MDG project, (b) bring them to scale (a goal the Government has been explicit to emphasize), and (c) considerably enhance their scope by incorporating them into a larger, more comprehensive approach that applies the best practices of other interventions.*

A particularly important lesson from the MDG project is that continuous technical support and monitoring are crucial for the creation of quality physical assets and their maintenance *after* project completion. The proposed Adaptation Fund project will build on this emphasis through technical capacity building and community engagement. The project will allow communities to capitalize to a much greater extent on the physical assets already created under with MDG project support.

TerrAfrica. The TerrAfrica program in Mauritania has led to the preparation and implementation of a strategic investment framework for sustainable land management (SLM). A multi-sector SLM committee was established by law and is coordinating all SLM investments in the country, including terrestrial activities that aim at mitigating GHG and fostering adaptation to climate change through SLM. Coordination of the proposed project with other SLM initiatives will be

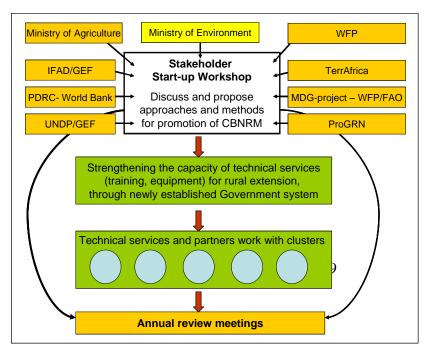
ensured, beginning with integrating key related actors in the proposed project's appraisal exercise.

The **IFAD/GEF** adaptation project "Support to the adaptation of agricultural production systems that are vulnerable to climate change" pursues the objectives of adding a required climate change dimension to the IFAD Poverty Reduction Project in Aftout South and Karakoro (PASK II) which seeks to improve the living conditions and income of the targeted populations, taking into account, among other things: (i) the strengthening of the targeted population's participation in local development/partnership; (ii) the conservation and recognition of the value of the natural resources for/by the local targeted populations; (iii) the promotion of an economic growth rooted in the sphere of the target populations and based on the development of local opportunities. The project intervenes in three prefectures located in three different wilayas: M'Bout in the Gorgol region, Ould Yengé in Guidimakha and Kankossa in Assaba. This means that geographic overlap with the proposed project will only be possible in a small part of the proposed project area.

The **IFAD/GEF SLM project** "Participatory Environmental Protection and Poverty Reduction in the Oasis of Mauritania" under Terrafrica, aims at the sustainable protection of the productive land and water resources of the oases, help conserving local biodiversity so as to control and mitigate land degradation and desertification, and protect the natural integrity, functions and services of oases ecosystems resources in the arid and semi-arid plateaus of Mauritania (Adrar, Tagant, Assaba), covering part of the proposed project area. The potential geographic overlap with the proposed project is thus even smaller.than with the GEF adaptation project.

When intervention clusters are identified, the elements of any relevant projects being carried out in the project area will be carefully considered and their stakeholders be involved: where good opportunities for synergies are identified and mutually agreed upon, co-location will be sought; where risks of duplication prevail, the present project will focus on different project areas. Mutual sharing of experience and learning of lessons will be promoted by including project stakeholders to the annual reviews where progress is discussed and lessons are identified.

The project will also build on the UNDP/GEF project "Conservation of Biodiversity Through Participatory Rehabilitation of Degraded Land in Arid and Semi-Arid Cross-Border Zones of Mauritania and Senegal." That project offers valuable lessons with regard to community ecosystem rehabilitation and livelihoods improvement through income generating activities. A full examination of the project and its evaluation will be made during project appraisal and lessons – especially on providing adequate economic incentives to communities and the development of value chains - will be incorporated in to the full project document.



The joint learning of lessons, promotion of synergies and avoidance of any conflicts or duplications will be ensured by the close involvement of other project stakeholders in the project's overall steering and orientation. This involvement is illustrated below:

At the start-up of the project, government stakeholders as well as representatives for the relevant and active projects will participate in a stakeholder

workshop, where the project approach will be discussed, in particular methods for technical services to promote and support community-based natural resource management. The lessons and best practices proposed as a result of the workshop will be integrated into government's harmonized system for rural extension, and will form the basis for the training and capacity strengthening of technical services. These will then be directly involved – through the regional teams – in the work with landscape-based village clusters, promoting the preparation and implementation of local adaptation plans. This experience will be documented and shared with the wide range of stakeholders at annual review workshops. In this way, the project will promote synergies with all the relevant, related projects; promote joint learning; and to some extent will constitute a way of scaling up a number of the other initiatives, where these are found by the joint stakeholder workshops to have developed successful approaches.

G. If applicable, describe the learning and knowledge management component to capture and disseminate lessons learned.

Many activities in the proposed project, especially in Component 1 - early warning, awareness campaigns, inter-village associations and community radio - focus directly on sharing information, monitoring and knowledge management. The Government views this project as a learning model that will allow the national government and local communities the opportunity to review context specific approaches, establish best practice and scale up successful activities to achieve climate change resilience at scale.

During the design process an evaluation strategy will be developed and aligned to the expected outcomes of the project. Evaluation in addition to monitoring will provide the basis for the evidence- based approach proposed in this project. Also during appraisal, the need for special studies based on the overall objectives of the project will be assessed.

The knowledge management activities in the project will draw upon national actors and capabilities, and include community-based monitoring and evaluation. In addition, and specifically:

- ➤ In each village and cluster, a baseline will be established, both in qualitative terms (video footage, interviews with households, etc.) and quantitatively with respect to agreed upon indicators.
- ➤ In each region, quarterly progress reports with an agreed-upon, standardized structure will be prepared by project management and partners; these will be shared with all other regions as well as stakeholders at national level. They will along with individual monitoring reports form the basis for annual reports by project management.
- ➤ Each year, a workshop will join project actors from community, department, regional and national level as well as stakeholders from other, related projects to discuss opportunities and constraints, share experience and learning, and point the way forward (see explanation in section II.F above). The results of these discussions will be incorporated in annual work plans.
- ➤ WFP will work with MEDD to include all relevant reports and other information on the website of the Ministry. WFP will assist the Ministry with providing extracts of experience and lessons learned that can influence the formulation of new policies and programs, including the revision of the NAPA.

H. Describe the consultative process, including the list of stakeholders consulted, undertaken during project preparation.

This project is the initiative of MEDD, with strong commitment and support form the Ministry of Rural Development and Ministry of Social Affairs. MEDD requested that WFP help to prepare a comprehensive intervention to support climate-adaption drawing on its experience in the project area.

The project approach has been discussed with several communities during field visits undertaken during concept preparation. The concept has been reviewed and discussed at various levels of Government to ensure that the proposed activities are fully aligned with Government priorities and can realistically and cost effectively be undertaken within the time frame, and with the resources suggested. The present draft has been reviewed and endorsed by MEDD.

Consultations and joint site visits were carried out with FAO which will be a technical partner with the Government on the project.

The Lutheran World Federation has also been involved in identifying the project area and set of proposed interventions. It has vast experience in the field of community mobilization and involvement in the fight against desertification.

Consultations were also undertaken with UNDP, IUCN and GiZ (German Cooperation, one of the Ministry of Environment's key partners).

Further consultations, especially at regional and local levels, will be undertaken during project appraisal to fine tune the proposed approach and determine targeted areas.

.

I. Provide justification for funding requested, focusing on the full cost of adaptation reasoning.

Baseline: The Government of Mauritania has established a policy framework to address climate change threats through the NAPA and Second National Communication and finding resonance in the Poverty Reduction Strategic Framework, the National Strategy for Sustainable Development and the National Action Plan against Desertification. However, most measures have been focused at the national institutional level and concrete actions have been ad hoc. Where there has been planning and action at the local level, most activities have been short of technical expertise, have not explicitly taken an adaptation focus utilizing information on climate trends and threats, and have not put communities at the forefront. While sector specific projects are under implementation, they do not promote an adaptation focus and do not adequately consider the impact on food security which is a Government priority.

The Government recognizes that there are significant gaps in tools, information and capacities needed to assess climate change threats and a paucity of approaches to involve communities in developing adaptation actions that will help buffer them from increasing exposure to degradation and desertification. The lack of adequate food production and access to food in Mauritania is already a question of life and death for hundreds and thousands of people. Without this project, local adaptation planning and implementation in the country will be much slower to address the threats to food security.

Without concrete adaptation actions and livelihood support, the baseline scenario would see continuing deterioration in ecosystems, production systems, household food security, and livelihood security. Currently in Mauritania, most projects are limited to small areas and those that address desertification are not developed by the concerned communities. Most anti-desertification projects are focused on tree-planting and stop short of addressing the underlying human-induced factors of deforestation which is driven by food insecurity. With the exception of the reestablishment of *acacia sénégalaise* in limited areas, few current activities aim at strengthening the livelihood and long-term food security of vulnerable agro-pastoralists. Unless concrete adaptation measures, planned and implemented locally, vulnerability to threats and food insecurity will only increase.

Without the proposed project, a key priority in the Government's efforts to halt the advance of the desert would go unsupported. Unsustainable coping strategies would continue, including the concentration of increasing numbers of livestock in reduced areas of land, cutting trees for charcoal production and sale, and migrating to urban areas. Natural assets would fail to rebound. Economic opportunity would be lost. More people would leave the area. Others would suffer and die.

Adaptation Alternative: The Government's national strategies and programs reflect a commitment to tackle the impacts of climate change and, in particular, to put in place an enduring response to desertification. The Government's explicit aim in the proposed project is to build on past interventions, their success and failures, and bring solutions to scale which both address the underlying barriers to sustainable natural resource management and ensure longer-term sustainability.

Adaptation Fund resources would support the transition from a focus on planning and strategy at the central to level to the implementation of concrete actions at the local level. The proposed project would help make this transition by bringing together the three principal ministries which deal with these two areas – Environment, Rural Development and Social Affairs. In the past, there has been little communication or operational coordination between these ministries. The project will further step up coordination between local, departmental, and national government officials, and between representatives of village communities, with the aim of integrating climate change threats into local planning and the implementation of sector activities.

The project will promote the generation and use of climate information in an institutionally coordinated manner, through the linking of local early warning systems with regional and national systems. Information from all levels will also inform local contingency plans. Currently contingency plans are developed and in force only at the national level. Developing appropriate tools for climate change monitoring and planning at local level are important elements in developing a more robust national adaptation strategy for the country.

Critically, the project will leave behind a significantly strengthened group of people working in the Government and NGO technical services that will be able to interact with the most vulnerable populations and replicate the methodologies and approaches which will prove successful in the proposed project

The project will promote the incorporation of recognized cultural knowledge to address climate change risks and develop community plans to solve problems locally. It will help raise awareness of risks related to variations in temperature and precipitation, and the risks associated with desertification. Communities, and in particular women, will be involved in planning and designing

local solutions. Through a participatory planning process, local people will gain knowledge and understanding and be empowered to drive local solutions to respond to climate threats.

Finally, community driven concrete adaptation actions will be implemented based on their identification by beneficiaries and supported with improved technical capacity on the part of the Government and NGOs. These actions will include reforestation, water storage, rangeland protection and regeneration, and improved livestock and agriculture practices. The actions will be sustainable because of their provenance in the communities and because the pressure on land and water resources can be expected to be considerably reduced as a result of the proposed interventions to strengthen food security and livelihoods.

PART III: IMPLEMENTATION ARRANGEMENTS

A. Describe the arrangements for project implementation.

This section, agreed by Government, is generic and will be completed during project appraisal.

The project will be executed by the Government of Mauritania, under the overall supervision of the Ministry of Environment and Sustainable Development (MEDD) in collaboration with the Ministry of Rural Development and the Ministry of Social Affairs.

Village committees and Rural Development Associations will play a key role in early warning, adaptation planning, and conflict resolution.

Execution of physical works will be undertaken by communities themselves, with community leaders involved in selection, planning and monitoring.

WFP will provide support to MEDD and the management team, and assign a Project Manager to work with the management and regional teams team (see below). WFP will coordinate the processes of monitoring, evaluation and knowledge management with regional teams designated by MEDD and others. WFP will be responsible for developing the M&E plan and ensuring its implementation. WFP will assume financial oversight of the project and be accountable to the Adaptation Fund Board. WFP has aver all responsibility to ensure that the project achieves and measures expected results, and fulfills all reporting functions

A **Steering Committee**, comprised of MEDD, the Ministry of Rural Development, the Ministry of Social Affairs, and WFP will:

- approve annual work plans and budgets;
- review and approve annual reports and financial accounts:
- approve the composition of regional project teams;
- > approve any recruitments under the project; and
- > discuss and approve any proposals for the overall steering of the project, based on monitoring reports provided by the project team.

The Steering Committee will seek the advice of relevant and knowledgeable partners participating in a **Technical Advisory Group** comprised of relevant ministries, including the Ministry of Agriculture, Livestock and Fisheries, UN organisations, including FAO and UNDP, relevant bilateral partners, including GiZ, and experienced civil society organizations locally and internationally, including IUCN and the Lutheran World Federation.

The Advisory Group will:

- participate in project appraisal and the inception workshop, discussing past experience of climate change adaptation related projects and lessons learned, including best practice for the involvement and ownership of communities;
- participate in annual workshops where annual progress reports and draft work plans will be presented and discussed; and
- > contribute with relevant experience and expertise in all matters pertaining to successful project implementation and achievement of sustainable results.

A **Project Coordinator** will be based in the Ministry of Environment and Sustainable Development. The coordinator will:

- prepare annual work plans and budgets
- ensure good and open communication and cooperation between the project and all relevant stakeholders at national, regional and community level;
- supervise and support the implementation of annual work plans;
- coordinate the provision of technical assistance with the regional teams;
- supervise and support the monitoring of project activities and the indicators included in the project results framework.
- assure the quality of reports provided by the regional project teams;
- prepare annual reports;
- oversee budget execution according to plans and established rules.

Regional Teams will be established and comprised of partners recruited for the implementation of project activities in the various regions, including, in particular, staff of the relevant regional technical services. They will:

- work directly with communities, enabling them to identify their adaptation requirements and options, and to select their preferred adaptation actions;
- assist communities with the organization of internal discussions, including the selection of work participants;
- ensure that agreed upon activities are carried out with a high technical quality and applying methodologies corresponding to applicable technical standards;
- monitor the progress of activities as well as the development of indicators included in the project results framework; and
- provide regular progress reports to the project coordinator.

The regional technical services which will be a target in Component 1 will provide the foundation for the regional teams.

B. Financial and project risk management

The risk management measures in the table below will be assessed and adjusted on an on-going basis:

Risk	Probability	Response Measure
Communities find it difficult to take up the skills, learning and social cohesion necessary to secure protected areas	medium	Communities will carry out the adaptation actions that they themselves prioritize, and will invest their own resources in addition to those provided by the project. The high degree of participation and ownership promoted by the project, coupled with the provision of income to support what are now meager livelihoods, will render the risk of communities not sustaining project results very low.
There is little local specialized management and technical capacity related to climate change, particularly in the entities that are responsible for the project.	high	The strengthening of decentralized services is a strategic priority of Government, to which the project will provide valuable support. The project will contribute directly to increasing the Government's technical capacity at these levels.
Lack of adequately qualified partners	Low	A number of qualified partners with a similar project philosophy as WFP are working on the ground, and WFP has good experience in working with them.
People purchase greater amounts of livestock (beyond carrying capacity)	Low	The project will promote increased community sensitization as well as knowledge and skills concerning sustainable natural resource management. Communities will better understand the impact of livestock on their environment. Alternative sources of income will be promoted.
Outsiders bring in additional livestock	Low	Communities will better understand the impact of livestock on their environment and will attach a monetary value to the use of protected areas. This will counterbalance the interest of outsiders to bring in additional livestock.
People cut down planted trees for fuel wood (other than community forests)	Low	Community ownership (and this protection) as well as alternative sources of income will reduce this risk. In addition, Government is pursuing the strategy of replacing wood with natural gas in urban centres, which are the most important market for fuel wood from rural areas.
Natural disasters, in particular drought	medium	As a matter of routine, WFP prepares contingency plans in close collaboration with Government to detect and address risks early on.
Lack of complementary projects and inputs	Low	The project falls fully within Government strategies and related donor strategies. The project advisory group will involve all relevant partners and

C. Monitoring and evaluation arrangements and budgeted M&E plan

Project monitoring, reporting and evaluation will be carried out in accordance with WFP established procedures and standards and will be based on WFP's internal "Evaluation Quality Assurance System" (EQAS). Financial monitoring and accounting by the Multilateral Implementing Agency will follow WFP standards that are based on the International Public Sector Accounting Standards (IPSAS).

Key monitoring, reporting and evaluation activities will include:

<u>Inception workshop</u>, to be carried out within three months of project up-start, under the chairmanship of MEDD and with involvement of all major stakeholders, in particular the project advisory group, as well as centralized and decentralized government entities. The inception report to be provided on the basis of the workshop will form the basis for the first detailed annual work plan.

An in-depth <u>baseline</u> (to be developed within six months of project start) <u>and regular follow-up reports</u> concerning all indicators included in the project results framework (see below section D) form an integral part of the project, which has a strong learning dimension.

Short <u>quarterly progress reports</u> will keep the project stakeholders at decentralized and national level abreast of the most recent developments and events, including project activities, results achieved, problems encountered and plans to overcome these.

Detailed <u>annual reports</u> will provide full information on activities carried out, outputs produced and – to the extent possible – tendencies towards foreseen outcomes observed. The annual reports will be presented and discussed at an <u>annual workshop</u> – at which the advisory group and other identified stakeholders will participate - that will provide recommendations / endorsement for the proposed next annual work plan.

An external <u>mid-term review</u> will be carried out half way through project implementation. A <u>final report</u> will summarise all project activities and results. A <u>final evaluation</u> is foreseen to be completed within six months after project termination.

An indicative plan and costing for monitoring, reporting and evaluation is provided below.

Type of M&E activity	Responsible Parties	Budget US\$ (excl. staff time)	Time frame
Inception workshop	Project coordinator	5,000	Within 3 months of project start
Baseline study	Project coordinator, with the assistance of regional teams	15,000	Within 6 months of project start
Annual follow-up reports	Project coordinator, with the assistance of regional teams	40,000	Within the first 3 months of each project year
Quarterly progress reports	Project coordinator, based on information from regional teams and own observations	None	Quarterly
Annual reports	Project coordinator WFP coordinator	4,000	Annually
Annual workshops	Project coordinator	20,000	At the end of each project year
Technical reports	Project coordinator	None	As required

TOTAL INDICATIVE COST		\$ 144,162	
	External consultants		project end
Final evaluation	WFP coordinator	33,162	Within 6 months after
	WFP coordinator	,,,,,,,,,,,,,,,,,,,,,,,,,,,,,,,,,,,,,,,	project end
Final report	MEDD focal point	2,000	Within 2 months after
	External consultants		start
Mid-term review	Mid-term review WFP coordinator		18 months after project
	External consultants		

The monitoring and evaluation data generated will consist of financial, procurement and physical progress reports, information on compliance with environmental and social assessments, management frameworks, and financial audit reports. The issues to be reviewed will include the efficacy, efficiency, sustainability, and acceptance by stakeholders of project actions. Information on the achievement of quantitative targets will be supplemented with narrative reports. These reports will be made available in time to be reviewed and discussed by the Steering Committee during its quarterly meetings.

D. Results Framework, Milestones and Indicators

A complete results framework, including milestones, targets and indicators, will be prepared on the basis of further consultation and presented in the full project document.

PART IV: ENDORSEMENT BY GOVERNMENT AND CERTIFICATION BY THE IMPLEMENTING ENTITY

A. RECORD OF ENDORSEMENT ON BEHALF OF THE GOVERNMENT Provide the name and position of the government official and indicate date of endorsement. If this is a regional project, list the endorsing officials all the participating countries. The endorsement letter(s) should be attached as an annex to the project proposal. Please attach the endorsement letter(s) with this template; add as many participating governments if a regional project/programme:

M. Sidi Mohamed El Wavi	
First Adviser to the Minister	
Head of Mission	
Coordinator of the National Programme on	Date :
Climate Change (CCPNCC)	
National Focal Point UNFCCC	
Ministry attached to the Prime Minister in	Signature :
charge of Environment and Sustainable	_
Development	

B. IMPLEMENTING ENTITY CERTIFICATION Provide the name and signature of the Implementing Entity Coordinator and the date of signature. Provide also the project contact person's name, telephone number and email address

I certify that this proposal has been prepared in accordance with guidelines provided by the Adaptation Fund Board, and prevailing National Development and Adaptation Plans (.....list here.....) and subject to the approval by the Adaptation Fund Board, understands that the Implementing Entity will be fully (legally and financially) responsible for the implementation of this project.

Implementing Entity Coordinator:

M. Guy Gauvreau Country Director World Food Programme Mauritania

Date: Tel:

Project contact person:

Mr. Olivier Flament, Head of Programme, World food Programme Mauritania

Tel:

E-mail: Olivier.flament@wfp.org

Annex 1: Output based budget

		Budget per		Budget per
Comp	onent	component	Output	outpu
			10 technical services strengthened to access and analyse climate change information, to monitor local development and to mobilise and support communities	450.000
			Strengthening of Government's threat, risk and vulnerability analysis	225.000
		to nate see 1.656.800	Communities trained in climate change threats and adaptation measures which reduce vulnerability, in particular related to food in security	94.800
Support technical services and communities to understand climate risks and devise relevant and realstitic adaptation measures	services and communities to understand climate		100 local adaptation plans prepared by communities	200.000
	relevant and realsitic adaptation		Identification of adaptation technology requirements	20.000
			Community participation, in particular participation of women, in guiding decision making processes for project execution**	C
			20 inter-village associations established and supported***	25.000
			Monitoring system in place to track climate events in targeted areas	242.000
			Comunities share success stories and lessons learned, including the establishment and support of 4 community radios	400.000
		and 2 978 700	1,500 - 2,000 ha of sand dunes fixated	524.700
	Combat against desertification and erosion of productive zones		1,000 - 1,500 ha of vulnerable zones protected	831.600
2			1,000 - 1,500 ha of community forests established	811.200
20.00		Water retention structures built covering apporximately 500 ha	811.200	
			0	C
			300,000 trees for revenue generation and food planted in protected areas	626.400
Diversify and strengthen livelihoods of the most vulnerable population			4,000 technical staff and community leaders trained in livestock management, agricultural techniques and water utilisation	314.600
			5,000 technical staff and community leaders trained and equipped agro- pastroal IGA, including plant multiplication	329.000
		50 community cereal banks	500.000	
		6,000 technical staff and community leaders trained and equipped for poultry development	213.100	
			1,000 technical staff and community leaders trained and equipped for apiculture	198.120
			30,000 fuel efficient stoves built	288.800
			2,000 community members (mainly youth) trained an dequipped to build and maintain fuel efficient stoves	180.400

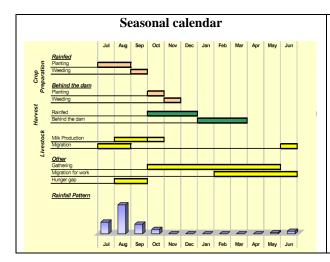
Total project costs 7.285.9	20	7.285.920
Project execution costs	9.5 percent	692.162
Project management fee	7.0 percent	510.014
Total costs		8.488.097
Government contribution	10 percent	848.810
Other funding		0
Funding requested from CCAF		7.639.287

Annex 2: Socio-Economic Characteristics of the Agro-Pastoralist Livelihood Zone



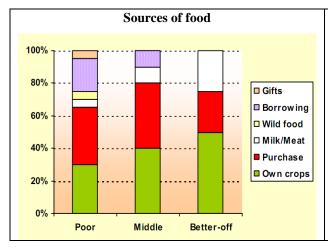
Historical trends: Changes in rainfall during the 1970s and 1980s have resulted in the deterioration of assets, especially among poor households. Loss of livestock due to drought and environmental degradation has forced some households to rely more on agriculture. For other households, the pattern of reduced rainfall has highlighted the need for diversification and so households have bought animals when they could afford them.

Recent trends: Population pressure together with recent climatic variability has pushed people to cultivate more widely on former pasturelands at these northern limits of viable rainfall for cereals (sorghum and millet). This affects both livestock potential (due to overgrazing) and agricultural potential (due to less frequent rainfall in the northern part of the livelihood zone).



The **seasonal calendar** highlights the high sensitivity of agro-pastoral areas to climate: rain-fed agriculture and pastoralism depend on reliable and sufficient precipitation during the rainy season (JAS).

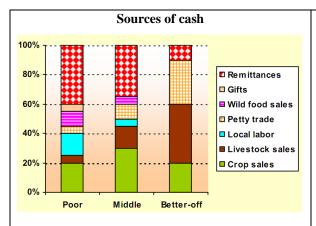
Under climate change, the timing of rainfall could be delayed with more intense precipitation in a shorter period, potentially leading to drier years and localized floods. This, in turn, would affect the quantity and quality of crop yields as well as of livestock products (milk). Ensuring a sustainable source of water is therefore critical in this livelihood zone.



A majority of households (60 percent) are considered to be poor in this livelihood zone. All wealth groups depend on climate-sensitive food sources (own production, purchase, milk and wild food) for their consumption.

The poor and middle wealth groups especially depend on markets. Potential food price increases due to changes in crop production could exacerbate the vulnerability of these groups.

Additionally, the high reliance on own production highlights the vulnerability of households in this zone to changes in rainfall that could affect crop production.



Although households in all wealth groups sell their crops, the poorer households sacrifice some of their insufficient food stock. They usually sell cereals to repay some of the debts obtained from borrowing money during the hunger gap.

The poor and middle wealth groups also depend to a large extent on remittances from Nouakchott and other cities, highlighting the important relationship between urban and rural areas in Mauritania.

Annex 3: Photographs referred to in project proposal